



2020 Heber City Council

March 17, 2020

Dear Heber City Residents:

The General Plan is the primary tool for guiding the future of Heber City. It contains the community's goals and policies on character and design, land use, open space and the natural environment, business and economics, neighborhood vitality, transportation and growth. It shapes the physical form of the City, yet it also addresses other aspects, such as community services, protection of sensitive lands and the character of neighborhoods and the community.

The General Plan provides a guide for day-to-day, short- and long-term decision making. Heber City's General Plan has three interrelated roles:

- It is an expression of the community vision, aspirations, values, and goals;
- It is a decision-making guide; and
- It fulfills State legal requirements.

The previous General Plan was adopted by a former City Council on July 3, 2003. The General Plan needed to be updated to reflect significant community changes and events such as rapid population growth, increased traffic and annexations. The City desired to have a very transparent and inclusive process for updating the plan so that its goals and policies would reflect the values of the community. Residents responded through several surveys, public meetings, public outreach at public events and online sources, steering committee meetings and open houses, and expressed concern about the need for better parks, gathering spaces, economic development, open space, trails, streets, dark skies, development patterns and the downtown.

The new General Plan incorporates the required sections of state law. Some of the state mandated elements have been combined, and some have been expanded beyond what is required. The plan is arranged into chapters categorized by the important principles identified by residents in developing the Heber City Vision Statement. These principles include (1) Quality Neighborhoods, (2) Centers and Gathering Places, (3) Open Space and Rural Character, (4) Outdoor Recreation, (5) Parks and Trails, (6) Mobility and Streetscapes and (7) Jobs and Economic Development.

The General Plan's goals and policies are implemented through ordinances, regulations, ongoing procedures, recommendations from City boards and commissions, and decisions made by the City Council. The General Plan is also carried out by private actions and initiatives in the community. This new plan will provide a new vision to guide the growth of the community for the next 30 years; thus, its name, Heber City Envision 2050.

Sincerely,

Kelleen Potter, Mayor Heidi Franco Wayne Hardman Ryan Stack Rachel Kahler Mike Johnston



Thank you to everyone who participated in Envision Heber by attending a meeting, taking a survey, spreading the word, or in any other way to make Heber City's future brighter.

Mayor

Kelleen Potter, Heber City Mayor

City Council

Kelleen Potter, Mayor

Heidi Franco

Wayne Hardman

Ryan Stack

Rachel Kahler

Mike Johnston

Planning Commission

Keith Rawlings, Chairman

Darek Slagowski ,Vice Chairman

Oscar Covarrubias

Dennis Gunn

David Richards

Steve Allen

Sid Ostergaard

City Staff

Matt Brower, City Manager

Tony Kohler, Planning Director

Meshelle Kijanen

Jamie Baron

Envision Heber Steering Committee

Marianne Allen

Brian Balls

Kristen Bybee

Stacie Ferguson

Ashlyn Fuller

Isela Jimenez

Philip Jordan

Rachel Kahler

Richard Lee

Lane Lythgoe

Jocelyn Lujan

Jim Mortensen

Larry Newhall

Matt Parker

Keith Rawlings

David Richards

Ryan Stack

Ryan Starks

Tom Stone

Don Taylor

Debra West

Consultants

Christie Oostema Brown, People + Place

John Janson

Jake Young

Meg Ryan

Ryan Bunnell, Ignition Creative Group

The People of Heber City

Photography: A special thank you to Jake Young for providing project photography and for contributing numerous photos from his collection to this document.

2023 General Plan Update

Mayor Planning Commission

Heidi Franco Dennis Gunn

City Council Dave Richards

Ryan Stack Darek Slagowski

Rachel Kahler Sid Ostergaard

Mike Johnston
Phil Jordan

Scott Phillips

Yvonne Barney
Joshua M. Knight

Robert M. Wilson

Oscar Covarrubias

TABLE OF CONTENTS

General Housing/Moderate Income Housing Plan

1: Introduction1	5: Centers and Gathering Places 39	How Could the Heber Valley Airport Change?
Introduction	Centers and Gathering Places Vision	9: Jobs and Economic Development 79
A Context of Growth	Guiding Principles	Jobs and Economic Development Vision
What Does Growth Look Like?	Central Heber	Guiding Principles
Issues Surrounding Growth	Beyond Central Heber	Existing Economic Climate
Establishing Direction: The Role of a Vision and General Plan 2023 General Plan Update	6: Open Space and Rural Character 59 Open Space and Rural Character Vision	How Could Heber's Business Environment Evolves 10: General Plan Priorities
2: Heber City Vision 5	Guiding Principles Existing Open Space System	Higher Priority Strategies
Heber City Vision	What Could Heber's Future Open Space System	Appendix 89
Topic Area Vision Statements & Guiding Principles	Look Like?	Heber City Downtown Study (Downtown
What is Envision Heber 2050?	Partnering Options	Redevelopment Service)
Public Meetings and Online Feedback A Vision for Central Heber	7: Outdoor Recreation, Parks & Trails 63 Outdoor Recreation, Parks and Trails Vision	General Plan Land Use Study (Lewis Young Robertson & Burningham)
3: Future Land Use 19	Guiding Principles	Moderate Income Housing Plan
Future Land Use Map and Definitions	Existing System	Presentation: Vision Celebration and General Plan
4: Quality Neighborhoods	What Could Heber's Future Outdoor Recreation System Look Like?	Kick-Off Presentation: Workshop Values Summary
Guiding Principles	8: Mobility and Streetscapes 71	
Existing Neighborhoods	Mobility and Streetscapes Vision	
New Neighborhoods and Rural Clusters	Guiding Principles	
Clean Air: Options for Residential and Business	Existing Transportation System	
Land Uses	What Could Heber's Future Transportation System	

Look Like?

How Could the Heber Valley Airport Change?



1: INTRODUCTION

Introduction

Heber City is at a crossroads in the midst of significant growth along the Wasatch Back. The City can choose to let development shape it, or the City can choose to shape development. Shaping a city is what planning is all about, and the effort to refresh city planning strategies is best initiated through a city's general plan – a vision for the future.

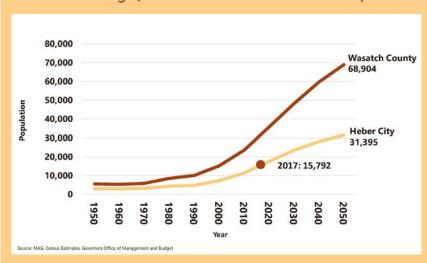
Heber City is located in a beautiful rural setting, but the growth that is being planned in areas beyond the community threatens the values that residents hold dear. They value open space, the rural atmosphere and the small town feel. These values could be compromised by the influx of new development if development does not meet the expectations of residents. This fact is not offered to imply that new growth is negative in some manner, but simply to suggest that new growth needs to help achieve Heber's vision for the future.

A Context of Growth

While Heber residents enjoy tremendous quality of life in the heart of a beautiful valley, the City also grapples with another reality: its context in a rapidly growing state and region. Utah's growth continues to be mostly homegrown due to the larger average size of our families, but the state

also attracts many new residents, who come for economic opportunities and the quality of life that places like Heber City offer. Just like the state as a whole, Wasatch County is experiencing rapid growth, expecting to double its population by 2050, reaching nearly 70,000 residents. Like the County, Heber City itself is likely to double its population by 2050, to reach a total of more than

The Big Question Is Not "Will We Grow?", but "How Will We Grow?"



Heber's population is expected to double by 2050. This population projection reflects numbers developed by our state, which provides population projections as a part of its planning. The state effort is informed by local government input.

The larger context of Heber City is Wasatch County, which is experiencing similar growth 30,000 residents. And growth is nothing new to the City. A 2018 Salt Lake Tribune article noted that for the second year in a row, Heber ranked No. 1 for growth among the nation's smaller "micropolitan areas," with populations between 10,000 and 50,000. Growth is a part of Heber's past, present and future.

What Does Growth Look Like?

Until the 1990s, Heber City's growth was concentrated in its historic core, featuring a tidy grid of residential streets surrounding Main Street.

In subsequent decades the City's growth pattern changed. The City grew beyond its grid and into a pattern that included strip commercial and more dispersed residential growth. Between 1963 and 2015, the City's footprint grew by about 2.5 times, with most of that growth happening in the last couple of decades. The visioning process explored land well beyond Heber's current boundaries, so residents and the City could be proactive about lands surrounding the city—land that Heber influences and is influenced by.

Key Facts: Population

17,093

2019 Population



2010-2019 Population Growth Rate



Median Age

Ave Household Size

\$62,826 Median Household Income (2019)

Educational Attainment



No High School

Some College

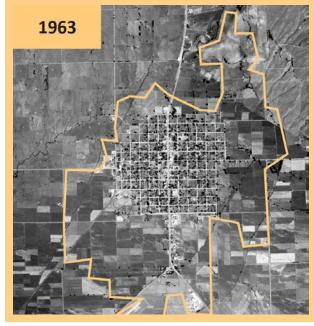


Graduate

Bachelor's/Grad/ Prof Degree

Source: ESRI/American Community Survey

Heber City: Growth in Recent Decades



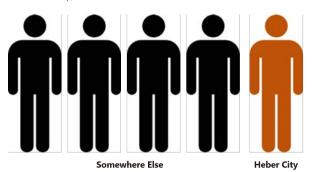




Issues Surrounding Growth

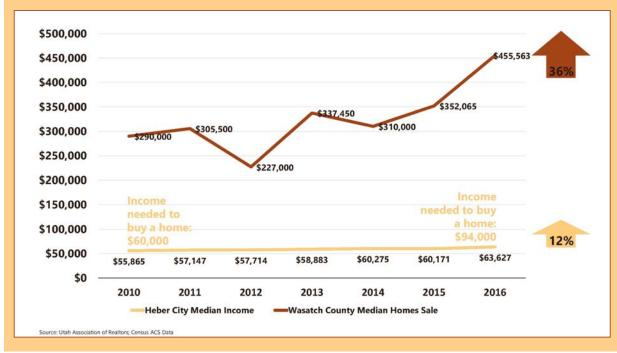
As the major regional hub for Wasatch County, Heber is central to many issues facing the greater area. The location, within a short drive of two major ski resorts with a third under construction, is in an area brimming with world class, year-round outdoor recreational opportunities, yet it is not far from the Salt Lake and Provo/Orem job markets. Combined, these factors suggest continued strong growth into the distant future. Rapid recreation-oriented growth and access to strong job markets also affect housing affordability. Increasingly, the ability to buy a home is out of reach for first-time home buyers, and workforce housing is in short supply. Household income is not keeping pace with rising housing costs in Heber.

Only 1 in 5 of Heber City residents work in Heber City proper; most others work in Park City, Salt Lake County, Utah County, or other communities in the area.



Median Household Income and Median Home Sales Price

This chart shows Heber City's median income in tan, and Wasatch County's median home price in brown. Income has not kept up with rising home prices. What's even more interesting is the annual income needed to buy a median priced home. In 2010, it was \$60,000. Now it's \$94,000. Increasingly, housing is out of reach for low to median income residents.



How growth is managed is a primary question for all of Wasatch County. In Heber itself there are many important issues that are being addressed with additional studies:

- The future of Main Street
- A new high school

- Airport expansion
- Bypass roads
- Housing affordability
- Transit feasibility
- A parks system master plan



Establishing Direction: The Role of a Vision and General Plan

General plans are the foundation that establishes direction on the "big" issues. Heber's Envision 2050 visioning process started with a survey,

a web site and then a workshop intended to ascertain issues of importance to everyone in the community. A community values assessment and a land use visioning exercise resulted in a vision map and vision principles. The vision map and principles became the foundation for this general plan.


Heber City's visioning process, Envision Heber 2050, described in Chapter 2, was a grassroots conversation about the future of the City. It provided an opportunity for Heber City residents to explore issues surrounding Heber's future and, in that context, conceptualize together the future they want to create. The process identified what residents need to preserve and enhance quality of life today, but also the quality of life for the City's children and grandchildren. Finally, the process laid the foundation for the development of this general plan, which represents a road map to the future envisioned by the public. Rather than diving into the general plan update, the visioning process provided the space to ask, "What do people want and how will our City provide it?" before moving directly to implementation strategies, which are embodied in the general plan.

2023 General Plan Update

In 2023, Heber City updated this general plan to include the Central Heber Vision, a guide for future growth and development in the Downtown District blocks surrounding Main Street, the Central Neighborhoods in the City's core, and the Recreation and Arts District on the west side of town. Chapters two and five contain most of the updates.



2: HEBER CITY VISION



Heber City Vision

Heber City is nestled in a green valley, brimming with historic agricultural uses, the beautiful Provo River, and unmatched views of the Wasatch Mountains.

Our residents value this beautiful and unique setting and are committed to preserving its character while growing and nurturing our City. Together, we desire to:

- preserve the **beautiful open lands** that surround us;
- create friendly neighborhoods and centers that focus homes, jobs,
 shopping, and recreation into places where we gather and interact regularly;
- enhance and strengthen downtown—the heart of our community; and
- grow, promote and diversify our **recreational opportunities**.

By focusing our growth in specific areas, we foster a vibrant community and a quiet countryside—a place residents and visitors alike will enjoy for generations to come.

Topic Area Vision Statements and Guiding Principles

Quality Neighborhoods

Heber City's neighborhoods thrive because all of them are valued for their unique characters, amenities and context. Residents with a range of incomes have access to great places to live, and all residential neighborhoods are stable, attractive options.

Principles:

- 1. Heber City will honor and enhance existing neighborhoods and increase their walkability.
- Heber City's new neighborhoods will be walkable and blend a variety of housing options and shared open space amenities.
 New neighborhoods will be within walking distance of a center, where neighbors can



- gather.
- 3. Rural and mountain residential clusters will enable residents to live in neighborhoods where housing is focused in a smaller area, resulting in the majority of natural lands reserved for shared open space with recreational, equestrian or agricultural uses.
- 4. Heber will maintain its clean air and dark skies so the City is a healthy and beautiful place to live.

Centers & Gathering Places

Centers enable Heber to maintain a small town feel by focusing new growth into distinct areas rather than dispersing growth across our City's surrounding open lands. Centers focus activities, providing a home base for visitors and a "living room" for residents.

Principles:

Downtown, Heber's historic center, will develop into an even stronger center and remain the heart of the community. Main Street, together with surrounding blocks, is a local and regional destination.

- Heber preserves, enhances, and improves access to its valued places and buildings on Main Street.
- 2. Heber improves pedestrian and bike accessibility, parking, and traffic conditions along Main Street.

Shared Values

Heber City residents share common values that will guide our growth:

- We value our people and the friendly, caring atmosphere that we create together.
- We value maintaining a small town feel even as we grow.
- We value an outdoor lifestyle and recreational opportunities, with the ability to access and enjoy the lands that surround us.
- We value the beauty of our mountain valley setting.
- We value a thriving downtown, the heart of our City.
- We value proactive planning to realize the future we envision.





- Underused spaces are reimagined into significant new places to work, live and enjoy time together.
- Downtown is a regional destination for annual gatherings and traditions that Heber residents and visitors enjoy.

New centers will be strategically located, connected to each other and the greater community, and offer walkable access to amenities and day-to-day needs.

 New centers should encourage many distinct features: outdoor gathering spaces; parks and plazas, schools; community centers; a mix of shopping, restaurants, offices; as well as a variety of housing choices, including more affordable options.

Open Space & Rural Character

Heber City draws a clear distinction between what is city and what is country, maintaining a distinct city that is surrounded by open land, valuable for



its beauty, ecology and agricultural function.

Principles:

- Heber actively works with neighboring communities and Wasatch County on strategies to implement the permanent protection of farmlands, natural open spaces, and rural character, to keep the distinct separation between communities.
- Heber City will work with the County and surrounding communities to create permanent farm and mountain land protection through such mechanisms as conservation easements and partnerships.
- 3. Heber actively clusters development to focus growth and protect remaining open land from dispersed development.

Outdoor Recreation, Parks & Trails

For Heber residents, outdoor recreation is a lifestyle and a passion. Both new and existing homes should have walking access to parks, trails and other outdoor amenities.

Principles:

- Trails connect residents to other neighborhoods, downtown and new centers.
- Trails provide access to the City's beautiful setting, including nearby canyons, mountains, lakes and the Provo River.
- 3. All neighborhoods have access to a park

- within walking distance, whether it be a neighborhood park or a regional recreation facility.
- 4. In general, recreational opportunities are diverse, well-maintained and accessible.
- Heber City meets its current and future park system needs through obtaining lands and trail corridors for a connected system of parks and trails.

Mobility and Streetscapes

Heber's streets are safe and inviting for all travel modes, including pedestrian, bike, car and bus.

- Heber emphasizes walkable streets that are comfortable and inviting for people walking and biking.
- 2. As Heber grows it continues using a well-connected street network system, similar to the historic pioneer grid.
- Heber maintains a system of bike routes around town, with access to desired destinations, and collaborates with neighboring communities on regional bike routes.



 Heber works with neighboring communities and the County on a bus system to connect our City with surrounding cities and nearby regional centers, including Salt Lake, Park City and Provo/Orem.

Jobs and Economic Development

Heber's economic vitality enables most residents to work in town if they choose. The City attracts and partners with employers in key industry sectors to locate downtown, in new town centers and in the business center on the south end of downtown.

Principles:

- 1. Heber fosters an environment that supports local business.
- Heber supports and grows its emerging recreation and tourism industry, as well as opportunities in technology, research and development, professional/office, medicine/ healthcare and light manufacturing.
- 3. Heber continues to support its historic economic status as a support center for

"The future is not some place we're going to, but a place we are creating. The paths to it are not found, they are made."

-Jane Garvey

What is Envision Heber 2050?

Heber City's visioning process, Envision 2050, was a grassroots up conversation about the future of the City. It provided an opportunity for Heber City residents to explore issues surrounding Heber's future and, in that context, imagine together the future they want to create. The process identified what residents need to preserve and enhance quality of life today, but also the quality of life of the City's children and grandchildren. Finally, the process laid the foundation for the development of this general plan, which represents a road map to the future envisioned by the public. Rather than diving into the general plan update, the visioning process provided the space to ask, "What do people want and how will our city provide it?" before moving directly to strategies, which are embodied in the general plan. The vision and principles on preceding pages are the result of the Envision 2050 process.

Vision Process Goals

- 1. Identify, honor and address values and "big ideas/issues."
- Create a vision statement and principles to the guide general plan and to be a standard to weigh current and future decisions against.

Even a minor course adjustment can have significant long-term impact.

Visioning helped residents and leaders take a 30,000 foot view of Heber and to look out a few decades. It may seem hard to see the effect of a visioning process when so much is happening in our community in the present time.

However, like a rudder that turns a ship, even small adjustments, while they may not seem to make much difference initially, over the long term make a giant impact on where a ship ends up. The

A Public Stakeholder Process

The process included a large steering committee of residents and community leaders—a diverse group of people with varied ideas but with a commitment to a public process and the greater good of Heber City. The steering committee met regularly, ensuring the visioning process would:

- 1. Provide research and information to the public both in person and online;
- 2. Seek broad public input through a variety of events and online opportunities;
- 3. Build the vision directly from public input;



- Use transparent methods throughout, so the nexus between what the public input and the resulting vision was clear; and
- Build momentum for implementation as residents and City leaders had conversations together and built trust.

The steering committee reviewed all feedback from the public and used it throughout the process as it worked alongside City leaders and consultants to create options for further public consideration as well as the final vision and principles.

Envision Heber's website, EnvisionHeber.com, provided transparency throughout the process, supplying project updates, breaking news and project progress, while also providing ways for people to share their ideas through several online surveys. Combined with in person events, the website delivered a locally unprecedented level of transparency and public outreach so that citizens could easily understand and trust the process.

A Scenarios Process

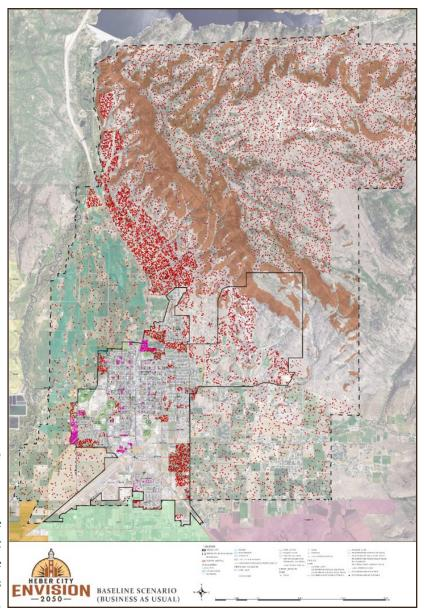
While the visioning process was a public process, it was also a scenarios process, which built a range of potential futures based on various conventional trends (trend scenario) and the public's ideas (alternative scenarios) and compared them, to explore the long-term consequences of the choices they could make today. Ideas from

citizens shaped the scenarios, and feedback on those scenarios shaped the vision. The visioning process enabled residents to identify the best options while acknowledging the reality of growth.

How Will Heber Grow?

Heber City's 2050 baseline projection (at right) is a picture of what growth might look like in 2050 if we simply follow existing zoning and grow in the patterns we have in the recent past. This scenario contains 12.900 new households, which includes the state's 2050 projection for Heber City, while also capturing approved units outside the City but in the vision study area. Will Heber add 12,900 households to the vision study area by 2050? We don't know. We might by 2040, or by 2060—we just know that

In this image, recent growth trends are projected out to 2050. Each red or pink dot represents a new household. If we follow recent trends, our future includes a dispersed pattern of growth.



we are likely to grow a lot, and it will be helpful to identify the growth patterns Heber residents prefer, so that when more growth comes, the City will be well prepared. The baseline projection is helpful because it shows our likely growth pattern if Heber follows recent trends. We can ask proactively, "Is this how we want to grow? What does this growth pattern mean for community identity? Jobs? Recreational opportunity? Rural atmosphere and agricultural heritage? Housing affordability? Downtown?" In contrast to the 2050 baseline projection, which simply carries current trend forward, a vision scenario charts a deliberate course toward a future that residents want.

Public Meetings and Online Feedback

First Public Workshop (March 2019) and Online Survey

Heber residents participated in a public workshop to explore Heber's context of growth and brainstorm options for the City's future. Residents were asked, "What do you value?" They added dozens of sticky notes to posters, answering questions about what they cared most about. A second activity at the workshop asked people to

imagine Heber's future in 2050, and to answer the following questions through a mapping exercise:

- As we grow, what do we need to hold on to?
- How shall we accommodate anticipated growth?

Tables of residents created 25 maps identifying how the City should accommodate and plan for growth while preserving and enhancing quality of life. Together, these activities enabled residents to identify what matters most to them and to voice preferences in the context of both their values and the reality of growth. Workshop presentations and a companion survey were also available online.





Thousands of Heber Citizens Helped Create the Vision

- 3 = public meetings
- 2 = mailers to every household
- Lots! = print/radio presence
- 23,324 = social media reach
- 2,500 = unique visitors to website
- 1200+ survey responses



What do Heber Residents Value?

In addition to basic values, there were also a number of big ideas that rose to the top after hearing from residents at the workshop and reviewing online feedback. Six big ideas were identified:

1. Open Space/Rural Character Preservation

The desire to preserve open space and Heber's rural character is not a new idea, but it was a loud and clear message, especially in regard to the North Fields. As the City and its residents contemplate open space preservation, they will need to acknowledge that property owners possess a "bundle of rights" that run with the land, including development rights, based on their zoning classification. Permanent open space preservation involves employing many strategies, including moving development rights and building them elsewhere, selling development rights, exchanging open spaces, conservation easements, zoning for large agricultural parcels, etc. Many of those strategies require both a voluntary seller and a funding source, likely a public one.



2. Trails

Heber residents want to connect their neighborhoods with the mountains and lakes that surround them. They imagine



continuing the Provo River Parkway up the canyon and into the valley (connecting Deer Creek Reservoir and Jordanelle Reservoir), accessing the mountains, and connecting priority destinations, including new centers.

3. Centers

A center combines the ability to live, work, learn and play all in one walkable place. This idea is similar



to historic town development, in which most places, including homes, shops, workplaces and schools, were connected to one another with a series of walkable streets. New centers were identified as important to future development.

4. Downtown Enhancement (Preservation and Redevelopment)

There is significant interest in enhancing Heber's



historic center. downtown. One concept embodied in this idea is preserving and restoring the spaces and buildings

downtown that make Heber. Heber. The second concept is reimagining spaces that are underused. Most newer retail spaces turn over every 25 years or so. As these spaces do so, there is opportunity to revitalize downtown. Adjacent mixed use is also embraced.

5. Neighborhoods with Open Space



Heber residents want to build subdivisions that include a variety of homes as well as significant open space amenities—a

neighborhood a park, tree-lined streets or trails, maybe a community garden. They also explored neighborhoods that are mostly open space, with larger acreage reserved for farming, recreation, or shared equestrian facilities, with homes clustered onto a small amount of the land.

6. Small Town Character (Even as We Grow)

Heber residents want to maintain a small town feel even as the City grows. The following encourages small town feel:

Separation: open lands surround the town, so it remains distinct from nearby communities



- **Downtown**: a distinct and vibrant place, the destination and commercial center of a
- **Building heights:** building heights a vibrant downtown with enough stories to



promote a strong economy without feeling like a big city

- **Unique character**: preserve historic architecture; support local businesses
- **Gatherings/gathering places**: city residents gather and celebrate together at more regular traditional annual events
- Village/neighborhood component: residents live in neighborhoods or villages that enable them to

see the people they know more often



Second Public Open House (May 2019)

The maps created by workshop participants and online survey feedback were used as the basis for alternative scenario development. The scenarios created from public feedback explored different ways Heber could grow, in contrast to the trend scenario. At an open house and online, residents reviewed the scenarios to identify the components of each scenario they preferred and didn't prefer.





The Numbers: Survey Results

Preferred approach to community life?

79%....prefer centers, either smaller town centers or larger destination centers over conventional subdivisions.

Preferred approach for new development? There's a lot of interest in new neighborhood forms over conventional subdivisions.

46%: Neighborhoods with open space

44%: Rural residential clusters

9%: Conventional subdivisions

Best approach for affordable housing?

75%: Blend it in [Blend compact single family, townhomes, apartment homes into neighborhoods (38%) or centers (37%).]

25%: Isolate it (Edges of town or along Hwy 40)

Streets: preferred emphasis?

85%: Walkable streets with sidewalks and street trees, with buildings lining the streets and parking to the side or behind buildings

Level of support for a bus system?

84%: Support [Fully support (59%) or somewhat support (25%)]

Trail you're most excited about?

66%: Lake-to-lake (Connect Jordanelle and Deer Creek via Provo River)

Preferred approach to economic development?

68%: Attract more/substantially more family-sustaining jobs

33%: Remain a bedroom community

Industries most important to Heber's future? (Top 3)

- Recreation and tourism
- Agriculture
- Tech/research & development

Preferred approach to conserving the North Fields?

Almost half want to permanently protect the North Fields by purchasing land or development rights, and there's a lot of support for maintaining 20-acre zoning.

Approach to conserving the Jordanelle Mountains?

77%: In addition to precluding development on steep slopes, significant open space is permanently preserved by clustering development in town centers

Components that best define "small town"

- 1. Unique character
- 2. Separation (open space between communities)
- 3. Gatherings/gathering places

% that prefer scenarios C/D, featuring centers & open space, to address the following values and goals:

78%: small town feel

78%: goals for open space

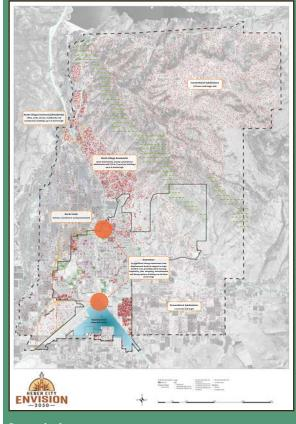
77%: goals for preserving views & scenic beauty

79%: fosters a friendly atmosphere

76%: overall preferred scenario

79%: best addresses needs of future residents

Trend Scenario



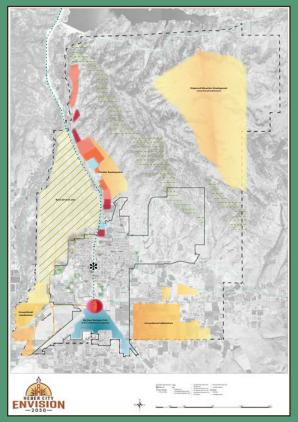
Scenario A:

Bedroom Community (Baseline Projection)

Public Preferences: What Did We Learn?

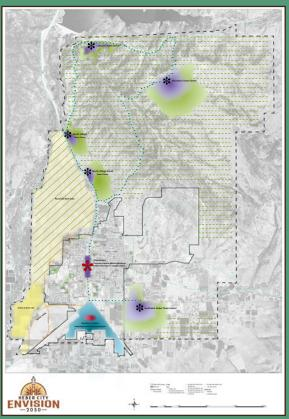
Overall, 76% of residents preferred Scenario C or Scenario D, with only 24% preferring the

Scenarios Created with Ideas from the Public



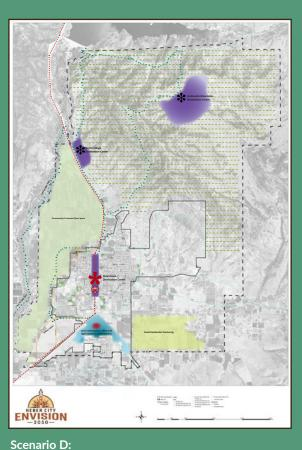
Scenario B:Corridor Focus

Scenario A or Scenario B. Scenarios C and D explored variations of the "big ideas" that came from the public at the initial public workshop, whereas Scenario A simply projected trend, and Scenario B was judged by many residents not to



Scenario C:
Town Centers with Neighborhood Open Space

be much different than Scenario A, though it did capture the feedback from some residents at the public workshop. Clearly, Heber residents want a future that is much different than a projection of recent trends. Heber residents embrace a future



Destination Centers with Rural Open Space

that preserves its open lands and creates vibrant centers for living and working.



Public Vision Celebration

The steering committee, City leaders and consultants used feedback from the public's review of alternative growth scenarios to create a vision (see the vision and principles at the beginning of this chapter) that represents Heber's values and hopes for the future. This vision was warmly received and celebrated at a final open house in August 2019. As with each step in the process, the website provided a complete summary of the process and its findings, as well as the vision itself. Heber City's vision represents a collective effort of hundreds of citizens over many months to identify how they would like to grow between now and 2050. It's inspiring to see the common ground among Heber's residents, and to know the City's future direction!

The vision map depicts one plausible way the vision principles listed at the beginning of this chapter could be applied between now and 2050. It features significant open space preservation; a vibrant downtown, town centers and business center; neighborhoods with open space; rural residential clusters; trails; and bus



North and South Fields are permanently protected. Land or development rights are purchased, and or

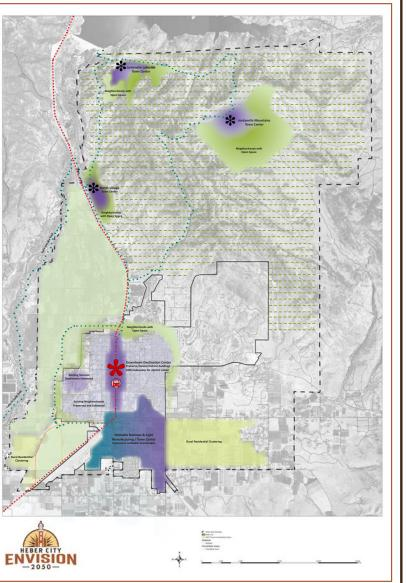
Mountains: Ridgelines, slopes, canyons and portions of mountain valleys are


are placed, precluding future development

lake trail along the Provo River

Trails: emphasis on long, linear trails, including a lake-

Bus Service: runs between Park City Heber and Provo







A Vision for Central Heber

In 2023 Heber City updated its vision to include a detailed vision for Central Heber, which includes the Downtown District blocks near Main Street, the Central Neighborhoods in the City's core, and the Recreation and Arts District on the west side of town and encompassing the Heber Valley Railroad depot area.

The Central Heber visioning process engaged hundreds of residents, business leaders, and other stakeholders in a variety of meetings, activities and events. Stakeholders guided the process, meeting six times over the course of the process. Six public meetings to enabled people to brainstorm possibilities through mapping and online surveys, evaluate scenarios through keypad polling and poster sessions, and come together at a final vision celebration. The vision and general recommendations from that process appear below. A large poster, pictured on the following page, provides detailed maps, recommendations, and illustrations, and is best viewed at envisionheber.com.

Central Heber's Vision

The heart of our community and region, Central Heber is a destination area featuring unique shopping, dining, and gathering areas for residents and visitors who enjoy a welcoming and peaceful environment with a sense of history and place in a beautiful mountain valley. Downtown is our economic catalyst, featuring our historic center and working, living, and public gathering areas in a mixed use environment, which help support street level retail, restaurants, and entertainment. Outdoor-oriented local and regional recreation are features at our Recreation and Arts Destination, which is the place to go to enjoy the train, rent a bike, enjoy a ballgame, or plan regional recreational adventures. Heber's quiet central neighborhoods provide places to live that are rooted in our history while also conveniently located nearby places to work, play, shop and dine.

General Recommendations

- 1. Highlight Heber's sense of history and place in a beautiful mountain valley, and its welcoming and peaceful environment.
- 2. Create a walkable, bikeable central city, with safe and pleasant streets.
- 3. Connect destination places and districts with interesting, pedestrian-friendly routes.
- Create increased living and working opportunities in the Downtown area, for economic resilience and to better support uses like shopping, dining, gathering, and entertainment.
- 5. Activate and connect public spaces on Main

- Street, including Heber City Park, Civic Center Block, and the Public Safety Block, adding amenities, activities, and attractions that people return to again and again.
- Enliven the streets in Heber's Downtown with features that provide interest and comfort and encourage repeat visits.
- 7. Create a new recreation/lifestyle gateway on the west side of town that supports existing and new arts, recreation, tourism, and outdoor-oriented pursuits, better positioning Heber as a destination for regional recreational opportunities.
- Provide a small neighborhood dining/ shopping area near the train station to provide amenities adjacent to tourism and sporting events.
- Create a new missing middle neighborhood east of the planned high school to provide needed housing options.
- 10. Preserve Central Heber's neighborhoods, enhancing their quiet, friendly atmosphere while providing options for new housing that fits into the historic fabric.

CENTRAL HEBER VISION

The heart of our community and region, Central Heber is a destination area featuring unique shopping, dining, and gathering areas for residents and visitors who enjoy a welcoming and peaceful environment with a sense of history and place in a beautiful mountain valley. Downtown is our economic catalyst, featuring our historic center and working, living, and public gathering areas in a mixed use environment, which help support street level retail. restaurants, and entertainment. Outdoor-oriented local and regional recreation are features at our Recreation and Arts Destination, which is the place to go to enjoy the train, rent a bike, enjoy a ballgame, or plan regional recreational adventures. Heber's guiet central neighborhoods provide places to live that are rooted in our history while also conveniently located nearby places to work, play, shop and dine.

GENERAL RECOMMENDATIONS

- 1. Highlight Heber's sense of history and place in a beautiful mountain valley, and its welcoming and peaceful environment.
- 2. Create a walkable, bikeable central city, with safe and pleasant streets.
- 3. Connect destination places and districts with interesting, pedestrian-friendly routes.
- 4. Create increased living and working opportunities in the Downtown area, for economic resilience and to better support uses like shopping, dining, gathering, and entertainment.
- 5. Activate and connect public spaces on Main Street, including Heber City Park, Civic Center Block, and the Public Safety Block, adding amenities, activities, and attractions that people return to again and again.
- Enliven the streets in Heber's Downtown with features that provide interest and comfort and encourage repeat visits.
- Create a new recreation/lifestyle gateway on the west side of town that supports existing and new arts, recreation, tourism, and outdoor-oriented pursuits, better positioning Heber as a destination for regional recreational opportunities. Provide a small neighborhood dining/shopping area near the train station to
- Create a new missing middle neighborhood east of the planned high school to provide needed housing options.

provide amenities adjacent to tourism and sporting events.

THE DOWNTOWN DISTRICT

Preserve Central Heber's neighborhoods, enhancing their quiet, friendly atmosphere while providing options for new housing that fits into the historic

> upport dining, shopping, playing, and gathering opportunities, providing a strong destination in the hea f Heber City. Historic Downtown (300 North to 300 South) features the richest suite of options for peop o return to again and again, from restaurants and shops to inviting public spaces and streets, making the trea a strong destination for residents and visitors. Alleys off Main Street as well as streets bisecting Mair

under the control of the control of

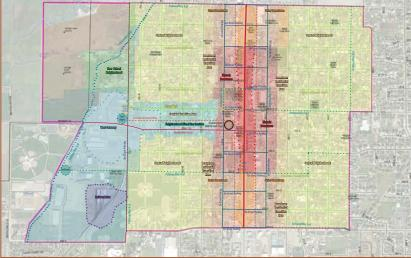
The Central Heber Vision poster includes detailed maps, recommendations, and illustrations, and is best viewed at envisionheber.com.

THE RECREATION & ARTS DISTRICT

he western gateway into Heber from Midway at 600 West and 100 South is anchored by a flex-space renue and plaza supporting the arts and recreational opportunities and lifestyle. It includes mixed uses ocusing on meeting day-to-day needs of nearby residents and visitors, and supporting and expanding scal and regional arts, recreation, and tourism opportunities. A small commercial area adjacent to the oad depot provides convenient options for dining and services. Needed missing middle and more onably priced housing is provided east of the planned high school.

WEST GATEWAY | NEW SCHOOL NEIGHBORHOOD | RAILROAD AREA





OUR DOWNTOWN IS FOR

CENTRAL NEIGHBORHOODS DISTRICT

In central neighborhoods, changes to housing is typical of older neighborhoods: maintaining and enhancing existing homes, rebuilding those that owners deem are no longer satisfactory, and adding attached accessory dwelling units. Detached accessory dwellings and flag lots are allowed to provide more neighborhood housing options, but in keeping with the feel of a predominantly single family residential area. The 100 South corridor between 600 West and Main includes new missing middle housing and neighborhood retail, restaurants, and services.









3: FUTURE LAND USE



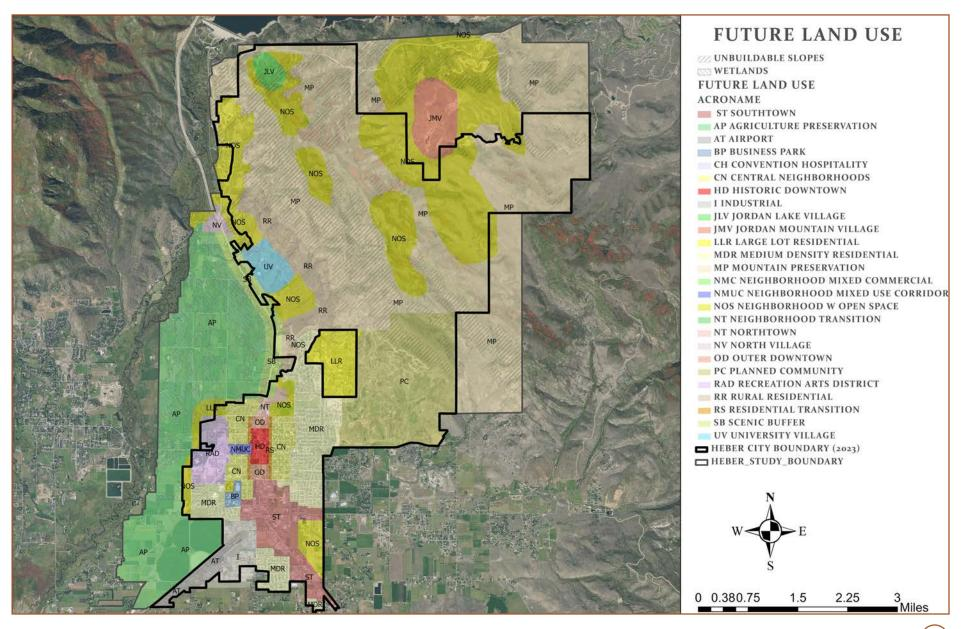
Future Land Use Map and Definitions

Heber's spectacular setting makes creating a future land use plan that embraces the vision for Heber particularly important. The design and patterns within new development areas are expected to follow the guidelines described in this general plan, which will be translated into updated ordinances. This chapter provides direction and guidance for future decisions to expand, modify or rehabilitate City infrastructure. It suggests where prudent public and private investments should be placed. It illustrates the future land uses that the City will support.

This chapter is comprised of a Future Land Use map which identifies various land uses that the City believes are consistent with the vision for Heber. Land uses are divided into categories which are identified on following the map. The edges or lines for each land use category on the map are not meant to be precise. Future land use

maps in general plans are purposely intended to be "general" and do not strictly follow property lines like a zoning map. They are a guide to the future land uses that the City has determined help achieve the City's vision.

Since the intent of the map is to guide with flexibility, future zone changes should generally conform to the land use districts described in this chapter. There can be discussions of "intent" and "general conformity" when there are situations where a proposal under consideration follows the City's vision and principles but where exact adherence to the map suggests a different outcome. The Planning Commission and City Council have discretion in applying the concepts found in this plan.





	District Type	Uses	Density Range / Scale (gross acreage)	Key Characteristics
	Central Neighborhoods (CN)	Primary: SFDs on smaller lots, with options for detached ADUs, flag lots Secondary: connective and corner small scale retail/ restaurants, bed and breakfasts, community gardens, along 100 South	3-8 units per acre 1-3 story height	A mixed neighborhood emphasizing a variety of housing types. Strong street connections to the downtown and the tourist center; bicycle and pedestrian friendly. Historic structures and homes enhanced.
Categories	Neighborhood Mixed Use Corridor (Frontages of Center Street and 100 South from 150 West to 600 West) (NMUC)	Primary: A mix of residential, missing middle housing, hospitality, retail, restaurant, office	3-12 units per acre 1-3 story height	Single family in scale (e.g. mansion homes, townhomes), transition area to central neighborhoods, historic structures and homes enhanced, possible activated alley, history walk, bicycle and pedestrian friendly.
rre Land Use Map	Historic Downtown (300 South to 300 North, 200 East to 200 West) (HD)	A mixed residential and commercial town center with historical architecture and active open spaces	Up to 4 story heights with step backs (interior block locations encouraged) Consider 2 story minimum height	Small business storefronts with historic architectural elements on first floors along Main Street. Interior block commercial/office uses blending with higher density residential. Includes on-street parking and bike accommodations, parking structures, and shared parking. Emphasis on historic beautification, placemaking, plazas, parks, historic walk, and activated alley.
Future	Outer Downtown (300 South to 600 South; 300 North to 500 North; 150 East to 150 West) (OD)	A mixed residential and commercial area supportive of historic downtown	Up to 5 story heights with affordable housing and additional design features	Gateway to Historic Downtown with mixed use blocks. Streets to include on-street parking and bike accommodations.
	Residential Transition Area (150 West to 200 West and 150 East to 200 East; generally 500 North to 600 South) (RT)	Single family and missing middle housing, retail, restaurant, office, neighborhood commercial, home based business, attached/detached ADUs, pocket parks and plazas	1-2 story height	Mixed use transition area to central neighborhoods. Streets to include on-street parking and bike accommodations.

	District Type	Uses	Density Range / Scale (gross acreage)	Key Characteristics
	Recreation and Arts District (RAD)	A recreation/arts mixed use center including residential, missing middle, hospitality, retail, restaurants, outdoor recreation, tourism, office, craftsman industrial, civic, educational uses.	1-4 story height (West Gateway) 1-2 story height (Railroad Area) 1-3 story height (New School)	Recreation and arts-oriented feel that highlights the railroad and recreational amenities and trails. New School a key area for multifamily/missing middle.
Future Land Use Map Categories	Jordanelle Mountain Village (JMV)	Primary: commercial and service uses intended to reduce trip generation to other town centers Neighborhoods: low, medium and higher density residential areas on slopes less than 30%, clustering options, schools	Base density established by a master development agreement. Overall property base densities may be transferred to the center and adjacent NOS by concentrating and clustering land uses. Up to 3-4 story heights in mixed use village 1 to 14 units per acre in residential areas adjacent to centers	A mixed use town center intended to serve the significant population on the upper mountain area, characterized by Mountain Modern architecture and mixed uses that include gathering spaces. Natural lands are preserved. Roads with swales and trails, clustering options, small lot and townhome options, significant open space, natural areas, schools.
	Jordanelle Lake Village (JLV)	Primary: hospitality, mixed uses, service and commercial uses Secondary: medium to higher density residential, schools	Base density established by a master development agreement. Overall property base densities may be transferred to the center and adjacent NOS by concentrating and clustering land uses. Up to 4 story heights in the town center	A mixed use town center with adjacent neighborhoods to serve the region's growing recreation/tourism industry, characterized by Mountain Modern architecture and mixed uses that include gathering spaces. Development blends into the slopes, and natural lands are preserved. Roads with swales and trails, clustering options, small lot and townhome options, significant open space, natural areas.
	North Village (NV)	Primary: hospitality and commercial/retail uses, higher density residential adjacent to the southern two quadrants at the intersection. Offices complement the town center. Secondary: SFDs, townhomes, limited multifamily complexes	14 to 30 units per acre Overall property base densities established by the North Village Overlay Zone may be transferred to the Village and adjacent NOS to create open space. Up to 4 story heights in the village center Residential clustering up to 3 stories with 4 to 20 units per acre in clustered locations	A mixed use village to serve the region's growing recreation/tourism industry and retail needs, characterized by Mountain Modern architecture and a greater range of mixed uses that include gathering spaces. Small lot, townhouse, and apartment developments, clustering, open space.



	District Type	Uses	Density Range / Scale (gross acreage)	Key Characteristics
Categories	Utah Valley University Village	Primary: an array of uses supportive to the University, including hospitality, training centers, small retail, gathering places, mixed use, and student housing. Secondary: tech uses, affordable housing	14 to 30 units per acre Overall property base densities established by the North Village Overlay Zone may be transferred to the Village and adjacent NOS to create open space. Up to 4 story heights in the village center Residential clustering up to 3 stories with 4 to 20 units per acre in clustered locations	A mixed use village created to support the growth and desirability of the UVU campus, characterized by Mountain Modern architecture and vibrant pedestrian gathering places.
Future Land Use Map Cate	New Neighborhoods with Open Space (NOS)	Primary: SFDs Secondary: townhomes, small lot and attached housing	3 to 20 units per acre Overall property base densities, established by the North Village Overlay Zone may be transferred to adjacent Villages to create open space. 2-3 story height limit	Small lot clusters, townhomes and open space achieved through clustering and generally located adjacent to centers
	Agricultural Preservation (AP)	Agricultural uses on large lot (20 acres), with minor residential use	1 unit per 20 acres	Dairy, grazing and grazing supportive crops with a homestead. Agricultural areas provide separation between communities.
	Mountain Preservation (MP)	Recreational uses using the preserved natural areas	1 unit per 20 acres transferred to mountain residential areas	Steep slopes over 30%, stream corridors, wetlands, areas providing separation between communities. Clustered housing with density transfers to the villages.
	Scenic buffer (SB)	Scenic highway corridors with adjacent trail systems, storm water retention and significant use setbacks	Setback minimum 150 feet from highway right of way	Natural and enhanced landscapes with trail systems adjacent to existing and proposed highways.

District Type	Uses	Density Range / Scale (gross acreage)	Key Characteristics
Rural Residential (RR)	Residential and agricultural mix in clustered patterns of development	1 to 2 units per acre; base density with clustering incentives for higher densities	Rural streetscapes with clustered housing and large open spaces in a natural, grazing, or agricultural use.
Medium Density Residential (MDR)	Primary: single family residential uses	3 to 6 units per acre	Existing single family neighborhoods with a mix of suburban and rural street standards.
Residential (MDR) Large Lot Residential (LLR) Planned Community	Primary: single family residential uses	1 unit per five acres	Mostly existing single family neighborhoods with expansive views due to large separations between homes
(DC)	Primary: large lot single family homes	1 to 2 units per acre	Existing neighborhood with significant open space and recreation uses.
South Town Center (ST)	Primary: regional commercial/office uses, health services, light manufacturing and tech businesses Secondary: medium to high density residential	14 to 20 units per acre Up to 3 story heights	A mix of businesses catering to the regional larger scale needs of Wasatch County. Includes big box retail opportunities.
North of Downtown Center (NT)	Primary: regional commercial/office uses, health services, incubator business complexes Secondary: medium to high density residential	14 to 20 units per acre Up to 3 story heights	A secondary regional hub.
Business Park (BP)	Office and tech uses	NA	High quality design and architecture.
Airport (AT)	Airport and air traffic related uses	NA	Runways, hangars, service shops and supportive commercial uses.
Light Industrial (I)	Manufacturing uses located generally within enclosed buildings, plus office warehouse uses	NA	Limited outdoor storage and activity; may allow for accessory apartments



4: QUALITY NEIGHBORHOODS

Quality Neighborhoods Vision

Heber City's neighborhoods **thrive**because all of them are valued for their **unique character, amenities, and context**. Residents with a range of
incomes have access to great places to
live, and all residential neighborhoods
are **stable**, **attractive** options.



Guiding Principles

- 1. Heber City will preserve and enhance existing neighborhoods and increase their walkability.
- 2. Heber City's new neighborhoods will be walkable and blend a variety of housing options and shared open space amenities. New neighborhoods will be within walking distance of a center, where neighbors can gather.
- Rural and mountain residential clusters will enable residents to live in neighborhoods where housing is focused in a smaller area, resulting in the majority of natural lands reserved for shared open space with recreational, equestrian or agricultural uses.
- Heber will maintain its clean air and dark skies so the City is a healthy and beautiful place to live.

Existing Neighborhoods

Heber City's existing neighborhoods have provided and will continue to provide a variety of housing options and living environments for the City's residents. Options include large single family dwellings with views of the region's open lands on the edge of town; historic homes on shady, tree-lined streets in the historic core; new, smaller lot subdivisions; and a variety of townhome and apartment/condominium homes closer to the City's center and along Highway 40. As Heber grows, investments in existing neighborhoods should enhance unique neighborhood characteristics and features. In general, the City's existing neighborhoods will benefit from continued investment in existing housing stock,

During the Heber City's recent visioning process, 85% of survey respondents were supportive of working toward more walkable streets. Access to parks, trails and open space was a common theme across both new and existing neighborhoods.

context-sensitive infill, streetscape enhancements to improve walkability and better access to parks and trails.

Central Neighborhoods District

In central neighborhoods, changes to housing is typical of older neighborhoods: maintaining and enhancing existing homes, rebuilding those that owners deem are no longer satisfactory, and adding attached accessory dwelling units. Detached accessory dwellings and flag lots are allowed to provide more neighborhood housing options, but in keeping with the feel of a predominantly single family residential area. The district includes the Neighborhood Mixed Use Corridor, an area along 100 South and Center Street between 600 West and Main. It includes new missing middle housing and neighborhood retail, restaurants, and services.

Character


 Quiet, pedestrian-friendly streets with a range of homes built across decades, supported by a neighborhood corridor that includes additional housing options and convenient neighborhood retail, restaurants, and services.

Focus

 Residential, with some neighborhood retail and commercial along 100 South

What Could Heber's Central Neighborhoods Become?

Over time, the historic core could become a consistently beautiful area. Imagine tree-lined streets, upgraded homes, new architecturally pleasing housing, and a wonderful place to walk and bike, with connections to the entire City. Heber's Central Neighborhoods and Neighborhood Mixed Use Corridor could be the most desirable neighborhoods in Heber, offering a range of housing types, convenience and historic character.



Features

 Pedestrian-friendly streets with bike network, neighborhood parks, a potential alley pilot project between 100 South and Center Street, history walk connecting the original train depot and the Civic Center Block, historic structures and homes enhanced





Central Neighborhoods District Vision Map: Excerpted from the Central Heber Vision Map, this illustration highlights key subdistricts, which are explained in the text on the surrounding pages. Central Neighborhoods are shaded yellow, and the Neighborhood Mixed Use Corridor is shaded blue.

Central Neighborhoods Central Neighborhoods Downtown Residential Transition Downtown Residential Transition Area Pedestrian Friendly Street Pathway/Bike Trail Corridor Transition Area ood Milwed Use Confider Possible Public Parking Lot/Garage 100 S **Destination Street** On-Street Parking Pedestrian Friendly Stree Central Neighborhoods Downtown Residential Transition Area Pathway/Bike Trail On-Street Parking Area Pathway/Bike Trail

Examples below and on opposite page of potential building types and neighborhood forms for the Central Neighborhoods District



Use Mix

Central Neighborhoods

- Residential: single family
- Open Space: neighborhood park
- Accessory Uses: home-based business, attached accessory dwelling units, detached accessory dwelling units with height equal to or lower than main home height, flag lots

Neighborhood Mixed Use Corridor

- Residential & Lodging: missing middle multifamily, hotel
- Retail/Restaurant/Office: neighborhood retail/ restaurant, neighborhood service, office (on commercial corners on 100 South)
- Open Space: pocket park/plaza, neighborhood park
- Parking: on-street public parking, private parking lots behind buildings

Corridor Transition Area (area between mixed use corridor and neighborhoods)

- Residential: missing middle, single family
- Open Space: pocket park/plaza, neighborhood park

Building Height

• Up to three stories

Strategies - Central Neighborhoods District

- Consider land use changes to grow the connection between Historic Downtown the Recreation and Arts District along 100 South. Consider tourism-based businesses, and more flexible options for homeowners, such as more flexible home occupation ordinances, live/ work opportunities, bed and breakfasts and other residence-based businesses.
- 2. Consider additional upgrades to existing zoning that promote reinvestment and infill.
- 3. Support improvements to existing homes. Establish and/or identify grants and/or loans for home repairs, façade improvements and efficient, attractive landscaping. Work with local business and historic groups to establish a historic home walking tour. This will encourage residents to improve and maintain their historic homes.
- 4. Use dark sky compliant lighting throughout the historic core.
- 5. Promote ordinance revisions for infill and flag lots to increase redevelopment potential, where appropriate.









What Could Streets in Central Neighborhoods Look Like?

Heber's historic core features many charming characteristics. As streets are improved, there is opportunity to retain desirable qualities and add new elements that increase beauty and safety. The image below features reduced pavement width, wide parkstrips, consistent walkways, street trees, lighting, swales with some irrigation ditches preserved, and both natural and more formal parkstrip plantings.



Where possible, Heber should retain the rural feel that Heber's open irrigation ditches convey. As the City moves toward pressurized irrigation and working irrigation ditches are slowly replaced, some streets should be designated to preserve historic ditches and retain related rural context. Since existing ditches and street-adjacent swales will accommodate storm water for the near future, a phased approach is suggested. A more detailed streetscape plan and streetscape options should be considered.

Existing Neighborhoods Outside the Historic Core

Heber residents that live in neighborhoods outside of the historic core enjoy a wide range of living opportunities, all relatively nearby the City's center. Like the historic core, as these neighborhoods age, Heber should support reinvestment to improve or enhance the quality of existing homes, encourage infill and new investment where possible, and implement context-sensitive streetscape plans that highlight the unique character of neighborhoods while improving walkability.

Strategies - Existing Neighborhoods

1. Create a citywide streetscape plan, strategy and program that explores distinct options for various neighborhoods, including older

- areas of the city encompassed in the historic grid as well as options for newer existing neighborhoods and future neighborhoods. Streetscape improvements include sidewalks, trails, street tree planting, street parking and setbacks. (see Chapter 8, Mobility and Streetscape for more detail)
- Enhance park access from existing neighborhoods. Add trail connections and new parks. Look for opportunities to consolidate stormwater detention in multi-purpose ponds that can also be used for recreation. (see Chapter 7, Open Space, Parks and Trails for more detail)

New Streets in the Mountains

While most of Heber's new streets will be in traditional neighborhoods and can implement ideas from the historic core image at left, some streets will be "collector" in nature, moving traffic between new and existing centers. These streets provide enjoyable travel through open spaces, whether driving a car or walking/biking on the adjacent trail. These streets feature narrow pavement width with right turn lanes, swales and off-street trails.











New Neighborhoods and Rural Clusters

Heber City embraces a range of new neighborhood options designed to provide a variety of beautiful, comfortable, convenient and safe places for all of its residents to live their lives.

New Neighborhoods with Housing Variety and Amenities

Public feedback during Heber's recent visioning process uncovered a strong desire for new neighborhood options that include both housing variety and amenities. This desire should be realized with new guidelines that enable flexibility in lot size, setbacks and housing type. This option provides for a broader range of household types—including young families, mature families and empty nesters—to live in a more diverse neighborhood setting with common open space areas for socializing and recreating.





Further, when combined with incentives, such as density increases, varied lot sizes and housing types allow developers to cluster housing to reduce the development footprint in order to establish common open space areas. This encourages higher quality design and distributes shared maintenance costs among more homeowners, keeping costs sustainable over time for each household.

The examples at right explore a more limited amount of high-quality open space over a larger percentage of open space. When ordinances require a high percentage of open space (30% to 50%), the result is often a configuration of homes on pad sites with a private outdoor patio area, but without a building lot containing individual yard space. With pad sites, the common open space is typically provided as shared landscaping surrounding homes, in addition to a landscaped detention area. This design format provides limited usable open space area for recreation, socializing and gathering.

What Could Heber's New Neighborhoods Be Like?

As Heber grows, residents have a strong desire to create neighborhoods that include a variety of housing options and recreational opportunities.

A recent survey found that 46% want this type of neighborhood compared with only 9% who want to continue building conventional subdivisions.

What's in every example at right?

- A concept for a 10-acre parcel
- 10% 20% common usable open space for recreation, socializing and gathering
- Quality streetscapes with street trees, lighting, and trails, pathways and/or sidewalks



(above) A standard 10-acre subdivision with minimal streetscape features and no common open space.

This plan suggests moving away from this pattern of growth in new neighborhoods.





Most open spaces in new neighborhoods will be the responsibility of homeowners in the development and will be governed by a homeowner's association. The developer or association will improve the space for recreation. restore it to a natural state, create a community garden or perhaps lease it to a small plot farmer. However, the City may want to assure public access through acquisition in the development process or agreements to that effect. A systematic approach to consider is for the City to determine priority areas for open space that might further other goals such as stormwater retention or trails. Trail systems along creeks, canals and utility corridors, connected to mountain area trails. could provide a more functional and distinctive connected series of open spaces.

Common open space area(s) should be rightsized for recreational needs, and right-priced for residents to sustain long-term care and maintenance costs through a homeowners' association. Open space quantity and design should be informed by an appropriate integration of storm water detention without compromising recreational use, and by an appropriate balance between outdoor common area and private yard space. In some cases, the City may want to acquire open space during the development process, to provide public access. These decisions should be informed by the City's parks and trails master plan.

Strategies - New Neighborhoods

- Create incentives or new zones to build neighborhoods that include a variety of housing types and quality open space amenities.
- Include quality building materials and architectural standards as part of new ordinances.

- 3. Sustain the long-term quality and value of these neighborhoods through:
 - a. Superior neighborhood design;
 - b. Quality building materials;
 - c. Integrating a variety of lot sizes and housing types;
 - d. Establishing private development covenants and homeowner's associations to ensure continual reinvestment in and maintenance of the neighborhood.
- 4. Open space amenities should be a central feature in a neighborhood and may include parks, plazas, trails, community gardens, small plot farms or other space that can be used by residents. Quality open space amenities include long-term management and maintenance plans.
- 5. Develop and implement streetscape standards to ensure walkability. Create new residential street cross sections that are comfortable





and safe for pedestrians. Consider crossings, pavement widths, traffic speed, park strip width, street trees, sidewalk widths, etc. (see Chapter 8, Mobility and Streetscapes for more detail)

- a. Connect new neighborhoods to centers with sidewalks, pathways and/or trails.
- Connect new neighborhoods to existing regional or local trail systems when possible.
- 6. Consider a new neighborhood design process that analyzes priority destinations for pedestrians and focuses the design process on achieving a walkable community first, as opposed to the greatest number of lots.
- Consider an incentive-based system with a base lot size that can be reduced by exceeding city goals for open space, walkability, trails, views and stormwater reduction.
- 8. New neighborhoods at Jordanelle Mountain,

Jordanelle Lakeside and North Village

- a. Create walkable, compact neighborhoods with significant natural open space and mountain-themed village town centers.
 - Create design standards for interesting "mountain modern" residential architectural features.
 - Promote deed restricted workforce housing in the villages and inclusionary affordable housing for a portion of new housing.
 - 3. Create trail systems with greater separation from roadways.
 - 4. Encourage increased residential densities in village town centers.
 - Develop a street connectivity and circulation plan that does not rely on the highways to reach destinations. (see Chapter 8, Mobility and Streetscapes for more detail)




- Consider more hospitality and entertainment options near the highways.
- 7. Consider design standards for outdoor and indoor storage facilities, and promote the placement of such facilities in less visually prominent locations through ordinance amendments.







How Are Rural & Mountain Residential Clusters Developed? (100-acre example)



Existing Condition:

Parcels feature historic farming operations, and owner is considering options for future development.



Conventional Development Pattern: 88 units
Underlying one-acre zoning employed to create
standard subdivision with uniform lot sizes, eliminating
agricultural uses.



Residential Cluster Alternative:

Clustered housing, flexible lot sizes and a density bonus enable a profitable project while permanently preserving remaining agricultural uses. This alternative could also be used to preserve natural areas in the mountains.

Rural and Mountain Residential Clusters

After the New Neighborhoods with Housing Variety and Amenities option described above, the option second most desired by Heber residents is the Rural Residential Cluster. This option clusters housing on about 25% of the development parcel, while permanently preserving approximately 75% of a parcel as open space. This option is best employed where larger acreages exist, so preserved open space is large enough to be viable for continued farming or ranching, for shared passive recreation (e.g. trails in a natural area), shared equestrian use or to provide a large open space that remains or is restored to its natural state. Developments should include clear plans for long-term open space management and maintenance. Areas for these types of neighborhoods include lands adjacent to north village and university village.



Strategies - Rural and Mountain Residential Clusters

- As part of a new zoning ordinance, create incentives or new zones to enable rural and mountain residential clusters that permanently designate open space for agricultural, natural, passive recreation or shared equestrian uses.
- 2. Update trail plans as new rural and mountain residential clusters are developed.
- Promote neighborhood safety by reviewing and updating as necessary community wildfire prevention plans and wildfire ordinances and development standards for hillside and mountain areas.

Clean Air: Options for Residential and Business Land Uses

Heber has relatively clean air today, but keeping that clear blue sky is a concern for residents. The Wasatch Front is notorious for temperature inversions, when warmer air gets trapped below colder air. Such inversions trap pollution close to the ground, creating air that is both ugly and unhealthy to breath. Occasionally, Heber residents can see the inversion from the Wasatch Front creeping up the canyon toward the Heber Valley.

Like the Wasatch Front, Heber Valley can experience temperature inversions. If we want to maintain air that is healthy and skies that are beautiful, we will need to be mindful of the pollution that we create and release into the air as the City grows. As our vehicles become more efficient, our homes and businesses will be the largest source of air pollution and should be a focus for maintaining air quality.

Water heaters and furnaces that burn natural gas and have not been updated create emissions that we do not see, but, as a percentage of the overall air pollution problem, our house and business heating systems start to take on a greater role because vehicles are getting cleaner and more are electric. In the Salt Lake Valley, on red burn days, wood stove fires are not allowed. Wood stoves add significant amounts of particulates, especially when the air is not moving, during an inversion.

Strategies - Clean Air

- 1. Explore ways to reduce air pollution from homes and businesses and improve efficiency.
 - a. Promote a water heater replacement program. Promote no "nox" water heaters and more efficient furnaces for long-term clean air benefits.
 - b. Eliminate wood stoves and/or prohibit use on stagnant air days.
 - c. Encourage rooftop solar installations.
 - d. Explore potential strategies with Heber Power and Light.

- Explore no idle programs for vehicles and electric vehicle facilities such as charging stations.
- 3. Promote and support the Heber Valley Regional Air Quality Board.
- 4. Adopt a clean air program with priorities, time lines and strategies.

During Heber City's recent visioning process, a number of survey respondents and meeting participants were concerned about long term air quality. Blue skies are one of Heber's valued assets.





What's the best approach to affordable housing?

75% Heber of residents say, "Blend it in!"

Based on survey responses from Heber's recent visioning process, 38% prefer to blend compact single family, townhomes and apartment homes into neighborhoods, and 37% say to blend these housing types into town centers. Only 25% wanted to isolate affordable housing at the edges of town or along Highway 40. The picture below depicts a home with limited square footage to reduce overall cost



General Housing/Moderate Income Housing Plan (MIHP)

When Heber's neighborhoods and centers provide housing for a broader range of household types and consider our school teachers, police officers, and service industry employees, more of our residents can enjoy living in a safe and comfortable environment, with convenient access to goods, services and amenities.

Heber City has recognized the great need for and difficulty of providing affordable housing for many vears and has been innovative in its approaches to creating more affordable housing. The City adopted its revised Moderate Income Housing Plan (MIHP) as part of the General Plan by Ordinance 2018-31 on August 16, 2018. Utilizing property values, census data, building permit data and data from the Utah State Department of Workforce Services, the City identified the existing supply of moderate income housing and identified the five-year moderate income housing need. The City analyzed residential zoning and identified how zoning densities affect opportunities for moderate income housing. Based on this analysis, the plan identified the following affordable housing needs for the next five years:

- 517 units of 30% AMI or less
- 429 units of 50% AMI or less

138 units of 80% AMI or less

The four primary goals of the MIHP include:

- Heber City will continue to provide a realistic opportunity to meet the estimated needs for additional moderate-income housing.
- 2. Heber City will continue to foster partnerships with non-profit organizations and developers, and identify new funding sources to implement affordable housing policies.
- 3. Heber City will continue to work with the County Housing Authority to increase the supply of affordable housing
- 4. Heber City shall biennially review the moderate-income housing plan element of its general plan.

The implementation strategies identified below exceed the requirements of Utah State Code Section 10-9a-403. The following four strategies from the 2018 General Plan update mirror Utah State Code recommendations for implementing three or more implementation strategies. Not only have these strategies been identified by the MIHP, they have also been adopted into the City's zoning ordinance and are already being implemented.

 Utilization of accessory apartments (aka accessory dwelling units). Accessory dwelling units are allowed in all residential zones in Heber City.

- 2. Consider inclusionary housing ordinances to close the future housing need gap. Heber City has adopted an inclusionary housing ordinance that requires 10% of all new residential units to be affordable housing that is aimed at those earning 30%, 50% and/or 80% of County average median income. The ordinance permits increased density, open space and spatial incentives to developers for providing affordable housing.
- 3. Consider deed restriction programs to keep new moderate income housing units affordable to target populations. As part of the inclusionary housing ordinance, Heber City requires that certain affordable housing units in the 50% AMI or lower category be deed restricted and often works with the County Housing Authority to accomplish this.
- Consider general fund expenditures to waive or reduce construction related fees that are otherwise generally imposed by the City. The inclusionary housing ordinance permits the waiver of building permit fees.

Potential Near-Term Work Efforts:

- 1. Update the accessory apartment ordinance to eliminate barriers.
- 2. Track spending of the affordable housing fund, and emphasize workforce housing.
- 3. Continue to require deed restricted housing

- aimed at the 50% AMI and below category, and track City progress.
- 4. Study the pros and cons of waiving building permit fees for qualifying projects or portions of projects. Track additional units produced.
- Consider areas for mixed use housing and mixed housing types, especially adjacent to the downtown and in emerging centers.
- Create a mixed housing types cluster subdivision ordinance.
- 7. Consider an update study of the fee-in-lieu program to assure that fees are reasonably commensurate with actual construction costs.







5: CENTERS AND GATHERING PLACES

Centers & Gathering Places Vision

centers enable Heber to maintain a small town feel by focusing new growth into distinct areas rather than dispersing growth across our City's surrounding open lands. Centers focus activities, providing a home base for visitors and a "living room" for residents.



Guiding Principles

Downtown, Heber's historic center, will develop into an even stronger center and remain the heart of the community. Main Street, together with surrounding blocks, is a local and regional destination.

- Heber preserves, enhances and improves access to its valued places and buildings on Main Street.
- Heber improves pedestrian and bike accessibility, parking and traffic conditions along Main Street.
- Underused spaces are reimagined into significant new places to work, live and enjoy time together.
- Downtown is a regional destination for annual gatherings and traditions that Heber residents and visitors enjoy.

New centers will be strategically located,

connected to each other and the greater community and offer walkable access to amenities and day-to-day needs.

1. New centers should encourage many distinct features, including outdoor gathering spaces, parks and plazas; schools and community centers; a mix of shopping, restaurants, and offices; as well as a variety of housing choices, including more affordable options.

Central Heber

Central Heber includes two distinct multiuse centers: (1) The Main Street District, and (2) The Recreation and Arts District, which are discussed here. Central Heber also includes the residential Central Neighborhoods District, which is discussed in detail in Chapter 4.

Central Heber Vision

The heart of our community and region, Central Heber is a destination area featuring unique shopping, dining, and gathering areas for residents and visitors who enjoy a welcoming and peaceful environment with a sense of history and place in a beautiful mountain valley. Downtown is our economic catalyst, featuring our historic center and working, living, and public gathering areas in a mixed use environment, which help support street level retail, restaurants, and entertainment. Outdoor-oriented local and regional recreation are features at our Recreation and Arts Destination, which is the place to go to enjoy the train, rent a bike, enjoy a ballgame, or plan regional recreational adventures. Heber's quiet central neighborhoods provide places to live that are rooted in our history while also conveniently located nearby places to work, play, shop and dine.

General Recommendations


- 1. Highlight Heber's sense of history and place in a beautiful mountain valley, and its welcoming and peaceful environment.
- 2. Create a walkable, bikeable central city, with safe and pleasant streets.
- 3. Connect destination places and districts with interesting, pedestrian-friendly routes.
- Create increased living and working opportunities in the Downtown area, for economic resilience and to better support uses like shopping, dining, gathering, and entertainment.

- Activate and connect public spaces on Main Street, including Heber City Park, Civic Center Block, and the Public Safety Block, adding amenities, activities, and attractions that people return to again and again.
- 6. Enliven the streets in Heber's Downtown with features that provide interest and comfort and encourage repeat visits.
- 7. Create a new recreation/lifestyle gateway on the west side of town that supports existing and new arts, recreation, tourism, and outdoor-oriented pursuits, better positioning Heber as a destination for regional recreational opportunities.
- 8. Provide a small neighborhood dining/ shopping area near the train station to provide amenities adjacent to tourism and sporting events.
- Create a new missing middle neighborhood east of the planned high school to provide needed housing options.
- Preserve Central Heber's neighborhoods, enhancing their quiet, friendly atmosphere while providing options for new housing that fits into the historic fabric. (Discussed in Chapter 4.)

Which scenario best preserves "small town" feel?

78% of recent survey respondents selected scenarios featuring **centers** and **open space**.

Surveys for Main Street and the general surveys performed as part of the visioning process indicate that **Main Street is important to nearly everyone in the community.** Residents want Main Street to become quieter and more walkable.





Downtown District Vision Map: Excerpted from the Central Heber Vision Map, this illustration highlights key sub-districts, which are explained in the text on the following pages.

Examples of potential building types and forms for the Downtown District

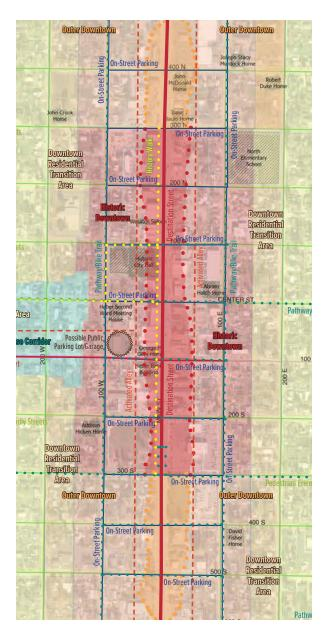












The Downtown District

Downtown is characterized by a vibrant business environment and ample housing opportunities that support dining, shopping, playing, and gathering opportunities, providing a strong destination in the heart of Heber City. Historic Downtown (300 North to 300 South) features the richest suite of options for people to return to again and again. from restaurants and shops to inviting public spaces and streets, making the area a strong destination for residents and visitors. Alleys off Main Street as well as streets bisecting Main provide quieter spaces for shopping and dining. Outer Downtown (north of 300 North and south of 300 South) offers the greatest opportunities for working and living near Historic Downtown. The District as a whole features Downtown destination branding and beautification.

The following provides detailed recommendations regarding character, focus, features, use, and form for the district.

Character

- Highly active destination downtown featuring living, working, playing, shopping, dining, and gathering opportunities.
- Historic/classic architecture in Historic
 Downtown District; historic themed but more
 flexible architecture in Outer Main.

Focus

- Major focus on business and housing that supports shopping, dining, playing, and gathering.
- Heber City Park, Civic Center Block, and Public Safety Block provide active park/plaza space for gathering.

Features

- Walkable streets
- On-street parking district wide
- Alley pilot project(s) behind Main Street for a quiet dining/pedestrian experience
- History walk on Main Street with a major feature at Civic Center Block
- Publicly owned historic buildings and places preserved
- Active destination public space at Heber City Park, Civic Center Block, and Public Safety Block

Placemaking

- Benches
- Outdoor dining areas
- Street trees
- Plaza space
- Fire pits/heaters
- Bike racks
- Activity structures
- Art/sculptures
- Planters

- Attractive streetlights
- Activity Spaces to Consider: skating ribbon/ rink, farmer's market, rock climbing wall/ boulders, food truck court, food hall, concert/ event amphitheater, fitness stations, water feature

Use Mix

Historic Downtown & Outer Downtown

- Residential and Lodging: missing middle/ multifamily, hotel
- Civic
- Retail/Restaurant/Office: neighborhood retail/ restaurant, neighborhood service, office
- Open Space: destination plaza/park
- Commercial use required on Main Streetfacing first floor facades in Historic Downtown, with limited percentage allowed for residential or office access doors
- Residential allowed on Main Street-facing first floor facades in Outer Downtown

Downtown Residential Transition Area

- Residential: single family, missing middle
- Retail/Restaurant/Office: neighborhood commercial allowed as a conditional use in Residential Transition Area east and west of Historic Downtown
- Accessory uses: home-based business, attached/detached accessory dwelling units,
- Open space: pocket park/plaza

Examples of potential building types and forms and streetscape for the Downtown District



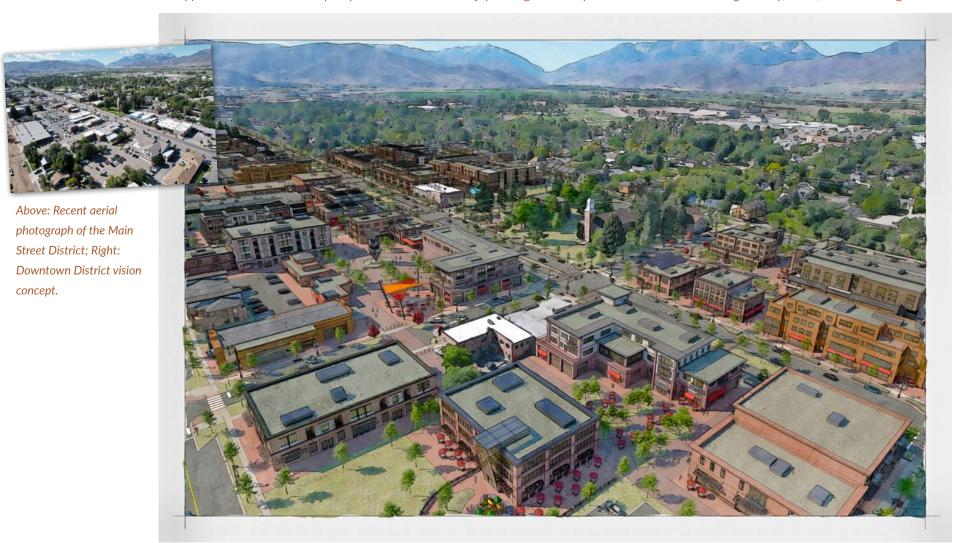






Before and After: Heber's Downtown District Vision Concept

As Heber grows, the Downtown District will feature new places to live and work, and especially places to gather together, to celebrate, to share a meal, to support a local artisan or shopkeeper. This is where we enjoy life together and practice our tradition of being friendly, warm, and welcoming.








Before and After: Heber's Downtown District—Civic Center Block Concept

We reflect on, remember, and celebrate Heber's heritage at Civic Center Block, highlighting the historic tabernacle and theater, daylighting Lake Creek, and creating interpretive elements commemorating our history. This space is also the center of our history walk, which runs along Main Street and then along Center Street, ending at the historic depot building.



Before and After: Heber's Downtown District—Civic Center Block Concept

Rather than developing all of the green space on the Public Safety Block, this concept preserves a large plaza for enjoying a meal in the shade or strolling through an exhibition or year round farmer's market out of the weather. The trees and buildings along the perimeter reduce traffic noise and provide space for a plaza, food hall, meeting rooms, or other amenities.

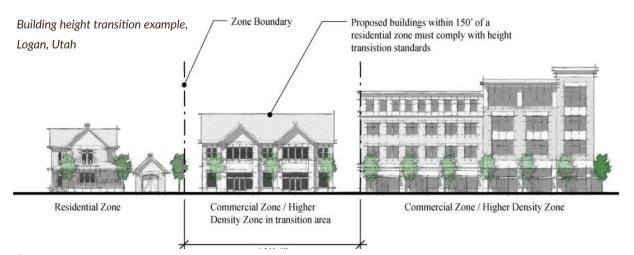






Step Back: a change in the vertical plane of multi-story buildings that preserves the pedestrian experience at sidewalk-level by setting the upper story building facade away from the street

Building Height Transition: a change in building heights, generally with taller buildings on more intense streets, with shorter buildings as the transition area nears single family bomes



Parking

- Striped on-street public parking district wide
- Private parking lots/garages, but not fronting Main Street in Historic Downtown area
- Public parking lot/public parking garage possible in future phase

Building Height

- Up to three stories allowed in Historic Downtown; with step backs up to four stories allowed
- Up to four stories allowed in Outer
 Downtown with step backs for buildings over
 three stories; up to five stories allowed if
 incorporating additional design features and
 affordable housing (on site or off site)
- Step backs required for buildings over three stories on Main Street
- Step backs required for buildings over two stores adjacent to publicly-owned historic places
- Building height transition required; buildings in Historic Downtown on 100 West/100 East frontages limited to three stories or less; in Residential Transition Area east and west of Historic Downtown limited to two stores or less
- Require other height-softening strategies
 (e.g. roofline variation, building modulation, attached features, corner cuts/plazas)

Visual Preferences

- Style: mix of existing historic and new modern and traditional
- Preferred building materials: brick, sandstone, glass, timbers, rock
- Apply existing design standard for classic commercial requiring historic/classic commercial features (e.g. storefront), but with flexibility for a mix of styles, especially in Outer Downtown
- Historic Downtown: increase existing design standards, and encourage a greater number of classical/historic building features

Strategies: How Do We Achieve Goals for the Downtown District?

- 1. Update City code to align with detailed recommendations, listed above.
- Create a Downtown Development Authority, such as a Community Reinvestment Agency (CRA), to provide a sustainable source of funding for community enhancements and a focused group that facilitates the improvement of downtown.
- 3. As part of a downtown placemaking and branding study, develop a set of unified community character elements to be implemented within the entire downtown corridor, to create a stronger sense of place.

 Use the City brand to complement downtown.

- 4. Increase activity downtown. Activate downtown through public spaces, including streetscapes, alleys, and parks that attract people, so that residents and visitors want to return over and over again. Create a design plan for the three public blocks (Heber City Park, Civic Center Block, and the Public Safety Block) that includes uses that bring people back on a daily basis and include free WIFI. Upgrade restrooms for safety and convenience, and request businesses to allow the public to use their bathrooms. Promote consistent business hours of operation, emphasizing Thursday, Friday and Saturday evenings.
- Create a unified pedestrian-friendly and bike-friendly streetscape for the entire Main Street District. Include wider sidewalks and bikelanes.
- Promote historic architecture in the Historic Downtown District. Beautify sidewalk areas and create a comprehensive set of façade/ storefront standards; incorporate into City ordinances. Fund implementation of a citywide façade program.
- 7. Create a parking plan and management strategy to maximize land use intensification and minimize parking needs.
- 8. Revise the sign ordinance to unify size and location; allow projecting and certain



A pedestrian-friendly sidewalk with planted bulb out that shortens pedestrian crossing distances



Mixed use buildings with ground floor retail add vibrancy



A shady sidewalk designed for living



Blade/projecting signage adds appeal



Potential Downtown Improvements





Main Street

Main Street is envisioned as Heber's premier destination—a place that's comfortable for residents and visitors to enjoy on foot, and a place that supports adjacent local businesses, restaurants, public gathering areas and quality housing and hospitality options. A reimagined Main Street includes the following features:

- Reduced pavement width and lower speed limits
- Wide sidewalks to accommodate walking, shopping and dining
- Interesting street trees and plantings for shade and beauty
- On-street parallel parking
- Medians and bulb outs to add beauty, reduce traffic speed and ease pedestrian crossings; mid-block pedestrian crossings
- Dark sky compliant lighting

East/West Streets Adjacent to Main Street

East/West streets in the blocks off of Main Street can support downtown activity, providing a pedestrian friendly means of accessing Main Street destinations, whether walking or driving into town. They could feature:

- Reduced pavement width
- Comfortable sidewalks and "parklets" to accommodate walking, shopping and dining
- On-street angled parking
- Planted medians and bulb outs to add beauty, reduce traffic speed and ease pedestrian crossings
- Mid-block pedestrian crossings
- Bike accommodations, including bike lanes and bike parking

- temporary signs, such as A-frames. Include wayfinding signs within the downtown corridor.
- Promote adjacent increased densities and mixed uses through ordinance updates. Increase and expand the alleys a parallel to Main Street for a unique pedestrian experience. Alleys could accommodate additional development and become the "quiet" space that visitors seek until Main Street is reconfigured.
- 10. Spur economic development by mixing land uses, specifically to attract services and amenities that will attract local residents. Offices, service uses, residential, and moderately priced restaurants and shops should be part of the mix. Increase retail diversity along the Main Street corridor, especially for smaller, local shops. Restrict national chains from Historic Downtown. See list of potential uses in Chapter 8.

Appropriate lighting can help keep skies dark.



- 11. Work with UDOT to reduce Main Street speeds, install raised medians within the spaces between turn-queue lanes along the primary downtown corridor, widen sidewalks, extend themed streetlights further north and south (assure dark sky compliance), replace distressed trees and plant additional large shade street trees, consider diagonal parking (with bike lanes adjacent to the curb) on the streets approaching Main, build larger bulbouts to reduce pedestrian crossing distances, add trash receptacles, add benches located near the buildings that face the street, and add distinctive bike racks. Consider "for sale" art and sculpture along the street and in public parks.
- 12. Enhance the gateways to downtown to ensure that people know when they have arrived.



Activate public spaces on Main Street to encourage community gathering and return visits



Mid-block crossings provide pedestrian convenience



Scooters could provide a mobility alternative



Public art adds interest along the sidewalk



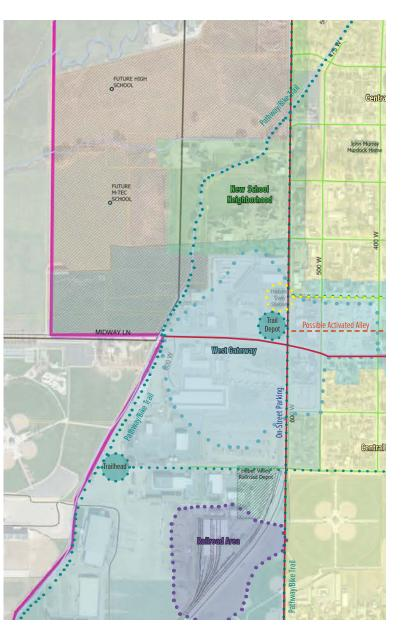
Recreation and Arts District Vision
Map: Excerpted from the Central Heber
Vision Map, this illustration highlights
key sub-districts, which are explained in
the text on the following pages.

Heber Valley Railroad is a key attraction in the Recreation and Arts District.



A potential building types and form for the Recreation and Arts District





The Recreation and Arts District

The western gateway into Heber from Midway at 600 West and 100 South is anchored by a flex-space venue and plaza supporting the arts and recreational opportunities and lifestyle. It includes mixed uses focusing on meeting day-to-day needs of nearby residents and visitors, and supporting and expanding local and regional arts, recreation, and tourism opportunities. A small commercial area adjacent to the railroad depot provides convenient options for dining and services.

Needed missing middle and more reasonably priced housing is provided east of the planned high school.

The following provides detailed recommendations regarding character, focus, features, use, and form for the district.

Character

An outdoor-oriented district that lets
 Downtown shine while supporting local
 arts and recreational activities and regional
 recreational destination pursuits.

Focus

Outdoor and recreational lifestyle, arts

Features

- Flex-space lifestyle center and gathering area
- Trails (including Spring Creek Canal Trail), trailheads, and a trail depot with bike rentals

- and repair
- Shuttle to Main Street
- Pedestrian and bike friendly boulevard along 600 West to connect the West Gateway and the Railroad Area

Placemaking

- Wide sidewalks
- Benches
- Outdoor dining areas
- Street trees
- Plaza space
- Fire pits/heaters
- Bike racks
- Activity structures
- Art/sculptures
- Planters
- Attractive streetlights

Use Mix

West Gateway

- Residential & Lodging: hotel, housing in mixed use buildings with ground floor commercial
- Civic: cultural assembly, performance and/or museum
- Retail/Restaurant/Office: neighborhood retail/ restaurant, neighborhood service, office (main floor retail/restaurant required)
- Open Space: active plaza, pocket park, conservation garden
- Parking: on-street public parking areawide, private parking lots

Railroad Area

- Retail/Restaurant/Office: neighborhood retail/ restaurant, neighborhood service, office
- Parking: on street public parking areawide, private parking lots

New School Neighborhood

- Residential: missing middle, multifamily
- Open Space: neighborhood park

Building Height

West Gateway

- Up to four stories
- Step backs required for buildings over three stories
- Encourage other height-softening strategies (e.g. roofline variation, building modulation, attached features, corner cuts)

Railroad Area

- Up to two stories
- New School Neighborhood:
- Up to three stories

Visual Preferences

- Style: classic materials and features, modern/ clean lines
- Preferred building materials: brick, wood/ composite siding, sandstone, timbers
- Design standards requiring classic commercial features (e.g. storefront), but with flexibility for a variety of styles (e.g. mountain modern)

Examples of potential uses, building types, and building forms for the Recreation and Arts District

















Public Preferences: How Do Centers Rate?

76% of residents completing recent visioning surveys preferred scenarios that included walkable, connected, vibrant new centers.

(below) The New Park center, in the Park City area, showcases Mountain Modern architecture with this mixed use building featuring ground floor retail/restaurants and upper floor hospitality. (below, right) Village Center in Holladay, while not Mountain Modern, provides an excellent example of a mixed use building featuring ground floor retail and upper floor offices. (below, far right) A Mountain Modern mixed use building in nearby Midway



Beyond Central Heber

Beyond Central Heber, the City expects to have several emerging and new centers gradually developing over the planning period. As annexations occur and new development is proposed, it is important to implement the City's "center focused" vision. Centers provide many benefits and are the best way to assure that the community vision for walkability and connectedness is achieved. Different types of centers are envisioned since they will be located in several unique locations.

What Are Heber's New Centers?

Jordanelle Mountain Village

Comprised of moderate slopes leading up from




the Jordanelle to flatter but considerably higher mountainous terrain, this development will include a town center of significant size. This center should be oriented toward everyday shopping needs and function as a gathering place for the residents of the development. Residential uses in and adjacent to the center will include compact housing types, could blend with other uses and should be concentrated to retain as much natural open space as possible. The density that could have been built over much of the property will be transferred to the center and surrounding mixed housing types. Neighborhoods with open space should connect to the center. A main road will provide the primary access, but additional access roads from the plateau down to Highway 32 will become increasingly important.





A Town Center Concept for the Mountains

As development happens in the mountains to the northeast, Heber envisions clustering development into town centers and nearby neighborhoods with open space and other amenities (see Chapter 4). This concept highlights a town center itself, linked to the City and other centers by a mountain connector featuring a pleasant road and trail. The center features a church, grocery, theater, hotel, offices, small shops and restaurants, as well as a variety of single family homes, townhomes, condos or apartments, and live/work units. Plazas, green space and trails support an outdoor lifestyle and anticipated tourism and recreation.





(far left) Heber City leaders and staff have studied Daybreak, Utah, as a model for new town center development. The community blends a variety of housing types and signature open spaces within walking distance of the town center core, which features shopping, dining and employment. The housing variety enables people to live there at all stages of life, whether needing a small flat, a single family home, an apartment or senior housing. (left) Centers provide opportunities for community members to gather and enjoy festivals, farmers markets and other activities. They also provide convenient access to things





Jordanelle Lake Village

Located adjacent to the Jordanelle Reservoir and along Highway 32, this center will focus on providing convenient goods and services for neighborhoods in the area, as well as hospitality options for the recreational activities already established and growing in Wasatch and Summit Counties. Due to slope issues, development will be concentrated along US 32. The density that could have been built over much of the property will be transferred to the center and surrounding mixed housing types. Neighborhoods with open space (NOS) should connect to the center.

North Village

At the major crossroads of Highway 40 and Highway 32, growth is anticipated to exceed many other areas of Heber due to the numerous developments occurring in both Summit and Wasatch Counties, including evolving ski resort destinations. This crossroads is logically one of the areas to receive much development pressure and will likely include major commercial, recreational, and hospitality uses, paired with compact mixed housing in adjacent residential neighborhoods (NOS). Trail connections to the mountains, along the canals, in the scenic buffer, and the planned lake-to-lake trail will be paramount.

Strategies - How Do We Achieve the Vision for New Centers?

- 1. Create a town center ordinance with flexible housing types, varying lot sizes and increased densities in the town center core.
- 2. Adopt design standards to promote interesting "mountain modern" architectural building features for the three centers.
- 3. Encourage workforce housing in the centers, as part of the City's Moderate Income Housing Plan.
- Provide parks, plazas and build trails that connect residents to regional and local trails networks, natural open spaces and the rest of the community.
- 5. Promote a greater concentration of hospitality uses in the North Village.
- Prevent standard strip commercial development through ordinance modifications.
- 7. Coordinate with the school district to establish new schools based on anticipated population and distances to be traveled.
- 8. Assure dark sky compliance for all lighting.
- Consider design standards for outdoor and indoor storage facilities, and promote the placement of such facilities in less visually prominent locations through ordinance amendments.









Heber's South Town could become an attractive jobs center while still providing regional retail and services.



Utah Valley University Wasatch Campus Town Center

Located near the south end of the North Village Town Center and including the open areas further south to the Wasatch Commons apartment complex, the Utah Valley University Wasatch Campus and its environs have the potential to become the southern bookend to the North Village neighborhoods and town center. The area currently includes the campus and significant vacant land before expanding out to several proposed developments. Land on both sides of the campus have potential to provide supportive development, which is critical to the success of the school. Supportive development could include additional affordable housing for the student population, limited retail and personal services, hospitality, and space for incubator businesses, including high tech and trades, which could be encouraged in the area through a flexible zoning philosophy.

Strategies - Utah Valley University Wasatch Campus Town Center

- 1. Design continuous parallel roads to US 40 that connect north and south of the school.
- 2. Provide opportunities for supportive businesses such as tech, retail and hospitality in close proximity to the school.
- 3. Promote affordable housing options for

- students and workers in the area.
- 4. Create and enhance trailheads into the mountains, but also connect trail and open spaces in a north south direction, using the canals.
- 5. Establish a US 40 scenic buffer that includes trails and stormwater provisions.
- 6. Promote transit connections to the area.

What Are Heber's Emerging Centers?

South Town & Tech Hub

How could the South Town area change over time? Located at the triangular intersection of SR 189 and US 40, this diverse area includes shopping, health services, light manufacturing, the airport, Wasatch High School, storage and housing, including a trailer court. It is a natural area for larger commercial businesses and "big box" developments since it is clearly an important crossroads. It is an area that can accommodate commercial uses associated with a regional hub community—building materials, discount shopping, car dealerships, etc. These uses consume considerable land area, need good vehicular access, and are in demand by the larger region.

This area also could support more jobs, especially in the tech industries. With good road access, potential transit in the future and an existing airport, the area has potential to serve an expanded tech sector.

While the area currently lacks walkability and cohesiveness, the eastern portion of the area could transform into a town center over time, while remaining areas could become more attractive and cohesive. To some extent, the results of the bypass study may impact properties in this area, but they could also create business opportunities. Although a mix of businesses and residential uses already exist, adding a "sense of place" to the area will help it emerge as a true center.

Strategies - South Town & Tech Hub

- 1. Unify the area with consistent streetscape standards, including five-foot sidewalks.
- 2. Create connections to the rest of the community.
- Through ordinance revisions, incorporate more town center characteristics as the area grows, especially on the east side, where the high school, the library, and professional/medical services already exist.
- Emphasize anticipated uses, including major commercial and light manufacturing, and include larger trucks in street design.
- 5. Promote rooftop and near the airport.
- Consider additional storage businesses, but control their location to assure they do not consume prominent corners and critical frontages.



6: OPEN SPACE AND RURAL CHARACTER

Open Space and Rural Character Vision

Heber City draws a clear **distinction**between **what is city** and **what is country**, maintaining a distinct city that
is **surrounded** by open land, valuable for
its **beauty**, **ecology** and **agricultural**function.



Guiding Principles

- Heber actively works with neighboring communities and the County on strategies to implement the permanent protection of farmlands, natural open spaces and rural character to maintain distinct separation between communities.
- Heber will work with the County and surrounding communities to create permanent farm and mountain land protection through such mechanisms as conservation easements and partnerships.
- Heber actively clusters development to focus growth and protect remaining open land from dispersed development.

Existing Open Space System

Heber currently enjoys highly visible open spaces. The North Fields provide a strong rural feel when coupled with the mountainside on the east side of US 40. From the south the views from Daniels Canyon are expansive, showcasing many rural

farms and the spectacular Wasatch Mountains to the west. To the east are views of large open spaces featuring farming and ranching functions. West of the airport, large open fields create a desirable separation between Heber and other communities. Retaining a sense of being a distinct community—not allowing the typical blending of communities that occurs in suburban areas—is a goal that Heber residents embrace. The nearby mountains contribute to that undeveloped feeling.

The issue that this chapter addresses is the potential loss of open space through development as the population more than doubles over the next 40 years. Although a bond for \$10 million recently passed to acquire open space in Wasatch County, those funds will not be enough to achieve the City's vision. Zoning for large lots may not work when some of those open spaces are not under the City's jurisdiction. A Transfer of Development Rights (TDR) system has been previously considered but never adopted. Creating a workable TDR system is not easily accomplished but could add a new property right that provides a conservation mechanism.

What Could Heber's Future Open Space System Look Like?

Community interest in open space preservation is focused on the North Fields, maintaining separation between communities and the mountainsides. An open space system that includes those areas, as well creates open space corridors using the creeks, canals and utility corridors, could help retain the open feeling that the community has now. Much of the currently visible open space is a result of views of the surrounding mountains, agricultural fields and wetlands, all of which may slowly disappear unless actively preserved.

Strategies - Open Space Preservation in Heber

- 1. Review and update rural zoning ordinances. Rural zoning should have a minimum 20-acre lot size. New incentives, such as additional clusters and on-site density bonuses, could be used to create larger open spaces. Consider starting a County-wide discussion about rural zoning, defined as 20-acre lots. Incentives to continue grazing and farming could be part of ordinance revisions.
- 2. Consider reviewing and updating zoning ordinances for highway corridors and City entrances, using overlays. Corridor overlay

- ordinances could include view preservation, different setbacks, lower building heights and minimize the size and types of signs, including billboards.
- Develop a system to purchase or transfer development rights with implementation through the zoning ordinance. Clustering bonuses may be a part of this process. The potential ordinance should transfer residential unit density into villages from areas between communities, using a defined priority open space ranking system. TDR works best if it becomes a condition of rezoning to higher densities where the development rights from rural/lower densities areas are acquired for higher density zoning requests. Both landowners and developers should be involved in the process. A similar system where priority open spaces are exchanged for ones that are more logical for development could also be established. This would preserve open space in areas identified by the City as highly supportive to the open space system.
- 4. Some communities are using a crowd sourcing fund raising process for the purchase of development rights. Encourage the use of the County-wide bond funds to purchase the North Fields development rights is a logical step. Consider additional bonding campaigns to purchase development rights

- or land for priority properties. Policies for large annexations should include a condition requiring deed restricted development agreements that permanently protect open space.
- 5. Revising ordinances to promote clustering as long as open space maintenance is addressed is a viable option, especially where it can be used in conjunction with an open space corridor. Consider linked open spaces that create corridors along creeks, rivers, utility corridors and canals. Creating ordinance incentives for farmers to continue their agricultural livelihood, such as density transfers, clustering, and preventing residential encroachment, can add help achieve preservation goals. Include wildfire risks and prevention programs as new development encroaches on natural areas.

A Link Between "Small Town" Feel and Open Space

Separation—maintaining open space between
Heber and surrounding communities—is the
second most important feature that defines "small
town" for Heber residents (according to a recent
survey completed as a part of the City's visioning
process). Residents want to preserve larger open
spaces that provide a rural feel and promote a
distinct identity for each community in the Heber
Valley.

60



Partnering Options

Working on an open space system will most likely necessitate expanding the focus on shared issues and priorities within the County. Open space preservation is an issue throughout the County and efforts to preserve open space are underway.

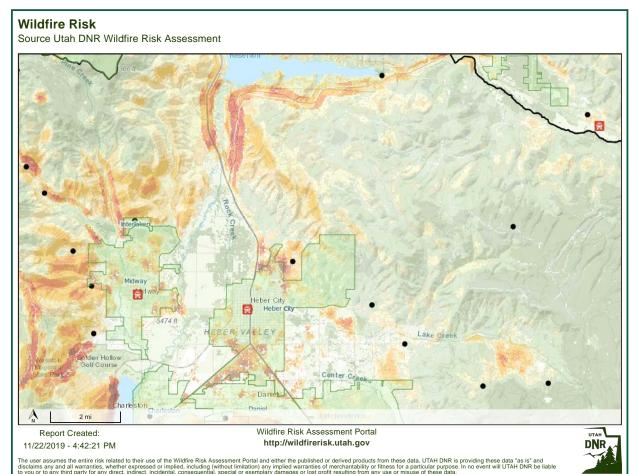
Strategies - Partnership Options

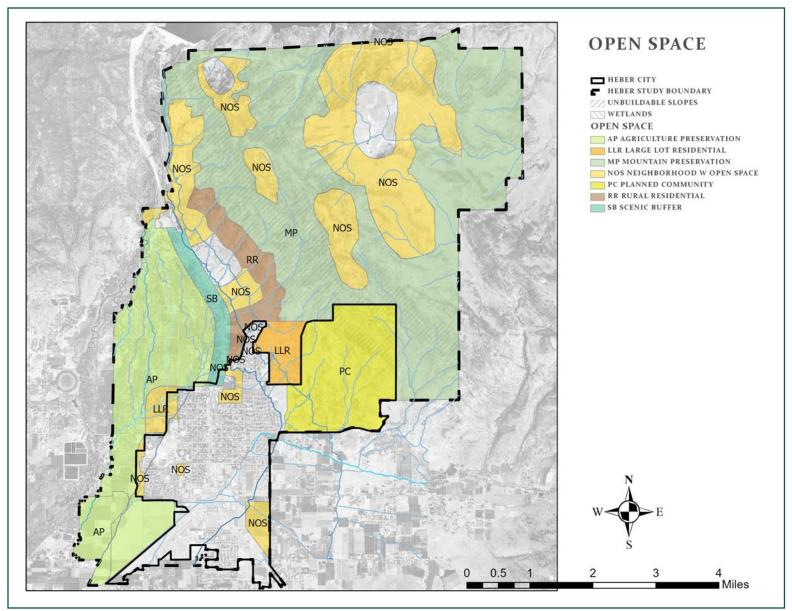
- Explore Federal and State funding options, such as the LeRay McCalister fund and the USDA, to maximize local investments in the purchase of development rights and/or the establishment of conservation easements.
- Partner with non-profits, such as Utah Open Lands, to offer conservation easements to owners of priority open space properties.
- 3. Countywide ordinances should prevent development, other than trails, on slopes greater than 30% through a coordinated Countywide series of ordinance amendments within each city and the unincorporated area. This should include preventing view obscuring ridge development through Countywide ordinance amendments and incorporate dark sky philosophies. Promote a Countywide effort to retain the open spaces between communities through such techniques as clustering and agricultural 20-acre lot zoning.
- 4. To assure greater focus the City could

support a coordinating council to manage a Countywide system of open spaces and trails, with a designated staff person and/or consider creating a non-profit organization/trust for this purpose.

5. The Heber Valley and regional conservation

efforts should be included in the branding and development of outdoor recreation and tourism. The City could explore ways tourism could financially support open space preservation through a hotel tax or recreation fee.















7: OUTDOOR RECREATION, PARKS AND TRAILS

Outdoor Recreation Parks and Trails Vision

For Heber residents, **outdoor recreation** is a **lifestyle** and a **passion**.

Both new and existing homes should have walking access to **parks**, **trails** and other **outdoor amenities**.



Guiding Principles

- Trails connect residents to other neighborhoods, downtown and new centers.
- Trails provide access to the City's beautiful setting, including nearby canyons, mountains, lakes and the Provo River.
- All neighborhoods have access to a park within walking distance, whether it be a neighborhood park or a regional recreation facility.
- In general, recreational opportunities are diverse, well-maintained and accessible.
- Heber City meets its current and future park system needs through obtaining lands and trail corridors for a connected system of parks and trails.

Existing System

Heber City and Wasatch County have an extensive recreation system consisting of trails, regional

athletic facilities and local parks. The regional parks and recreation facilities attract participants from all over the County and from more remote areas for tournament play. With South Fields Park, City Park and Wasatch High School, soccer and baseball are well supported in Heber. Multipurpose ball diamonds that are large enough to also provide soccer fields are a trend that is emerging across the Country and in Heber. There are few smaller parks in the City. Many of the parks are large in size and accommodate traditional sports with their associated fields. Pickleball is a growing demand sport, and new facilities are under construction.

Currently there are approximately 6 acres of parks per 1,000 residents in Heber City. Some Utah cities have a goal of 5 acres per 1,000, but the national average is 10 acres of parks per 1,000 residents. As population grows, it's important to increase park lands and amenities.

In 2016, Wasatch County completed a Regional Trails Master Plan, including recommendations for

Heber City and potential annexation areas. The Master Plan makes recommendations for regional trails connecting the cities and the County and for multiple types of trails. The document provides instructional information on trail types, construction methods and long-term goals. The City adopted an updated trails plan in 2018.

The nearby lakes, reservoirs, rivers, streams and mountains diversify recreational opportunities. Heber City has a location advantage over most communities with adjacent access to wild mountain areas and water bodies. These areas provide for additional activities, including fishing, boating, winter sports, ATV riding, motorcycle riding, mountain biking, hiking and equestrian activities. Heber City's location, setting and amenities are exceptional for outdoor recreation.

What Could Heber's Future Outdoor Recreation System Look Like?

Heber's recreation system should become an integrated network that promotes regional activities by the County and a more local emphasis for the City. The trail system becomes a part of an overall active transportation system in Heber that focuses on creating better connections to desired destinations within the community and to regional locations. Increased trail connections, internal trails, event spaces and more parks is the desired

local emphasis. Trails could connect throughout the County to a variety of destinations, into the mountains and along wetlands and streams. Trails may be constructed as wider sidewalks in some locations due to right of way considerations and to assure connectivity. Working together with the County, some regional park locations could be combined with other more local activities. Defining the relationship between the County and the City and then institutionalizing it for current and future generations is an important part of Heber's recreation future.

Establishing a trails coordination system, with a dedicated staff, could move the Heber Valley closer to its goal of a connected regional trail network. A shared trail coordinator model already exists in Cache Valley, which has very similar geographic characteristics to Heber Valley. The trail coordinator n Cache Valley is funded through contributions from each city and town, as well as the County. The coordinator seeks grants and donations, oversees construction, coordinates between communities and provides a central focus to the Countywide efforts. It has been a very successful program.

Recreation: Ideas from Residents

Resident input in the visioning process prioritized recreational uses, with trails being particularly important. When asked about trails, two thirds of vision survey participants said they are most excited about a lake-to-lake trail connecting Jordanelle Reservoir and Deer Creek Reservoir. Survey respondents also consistently desire a Countywide trails system. A recreation brand has also been suggested for the community.





Strategies - Improving and Diversifying Trails

- 1. Heber City should work with Wasatch County, UDOT, MAG, Midway, Charleston, Daniel, Hideout, local non-profits and other jurisdictions to collectively pay for a Wasatch County regional trails coordinator.
 - The coordinator will be funded by multiple jurisdictions and respond directly to paying jurisdictions.
 - The coordinator will oversee trail funding, including grants, general funds and fund raising.
 - The coordinator will oversee construction of trails.
 - The coordinator will oversee trail maintenance and volunteer efforts.
 - The coordinator will implement the

- coordination of trail construction and planning between the cities, the County, MAG, UDOT, and non-profits.
- 2. Plan and develop a lake-to-lake trail, connecting Jordanelle Reservoir to Deer Creek Reservoir.
 - The lake-to-lake trail should have multiple trailheads and access points.
 - The lake-to-lake trail should have multiple fishing access points.
 - The lake-to-lake trail should be planned for multiple user groups.
- 3. Continue to improve trails to valley and mountain amenities. Trails provide access to the City's beautiful setting, including nearby canyons, mountains, lakes and the Provo River.
 - The Trails Plan emphasizes the ability of residents and visitors to connect with

- natural areas from their front door.
- Trails are designed to be safe and separate from traffic as much as possible. Safe is defined as minimizing vehicular conflicts and roadway crossings.
- Trails should connect to downtown, centers, parks, schools and other key destinations. Parks should feature interior trails. Some trails should provide a "collector" road type function, anticipating greater usage.
- Parallel trails to canals and streams can provide major corridors of open space.
- Areas with established wetlands become potential open space areas and trail connection destinations that could incorporate boardwalks, wildlife viewing areas and interpretive signage.





OUTDOOR RECREATION, PARKS AND TRAILS

- Coyote Lane is emphasized as a major trail connection to the Jordanelle Mountain development. Coyote Lane or a nearby location may also need to become a road connection to the new development on the mountain plateau. If a road is required, it could be closed in the winter and provide a new cross country skiing area.
- Trail connections with the unincorporated area are coordinated and include, as per the adopted County Plan:
 - a) Railroad Trail (Heber Portion)
 - b) Mill Road and Canal Trails
 - c) Bypass Road multi-use trails
 - Main Street Bike Lanes north and south of the downtown
 - e) Canal Trail Connection from Coyote Lane trailhead to the Highway

- 4. Update and fund the working trails plan on a regular basis.
 - The working plan should be considered in all aspects of city planning. Update the plan every three years showing progress on trails and prioritizing next steps.
 - Prioritize and dedicate a portion of the annual City capital improvements plan to construct/improve new trails every year.
 - Plan and provide a budget for maintenance.
 - Create a parks impact fee that includes both parks and trails, which also accounts for the installation of parks and trails by new development.
 - Prioritize trails that are incomplete but could provide good access to desired destinations.



- All neighborhoods should be within a 1/4-1/2-mile or less from trail access points or trailheads.
- As part of the working trails plan, Heber
 City should develop trail user policies and
 post them on trailhead wayfinding signs
 and online. The trail user policies should







address all user types, including: horses, dogs, and people hiking, biking, horseback riding, walking, running, strolling, etc.

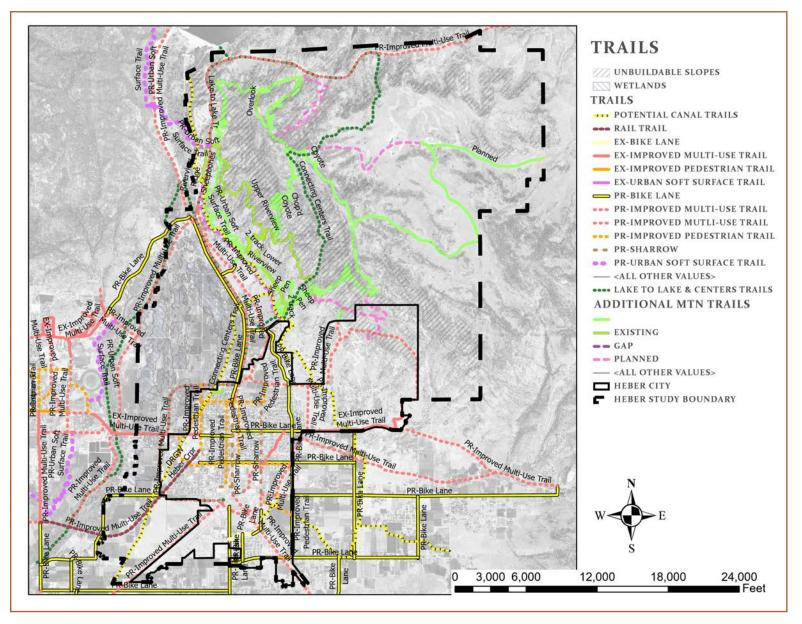
Strategies - Evolving Heber's Park System

- 1. Heber City will plan for providing usable and programmable parks for current and future populations at 10 acres per 1,000 residents. This policy will guide Heber City in acquiring the proper amount of park land to meet current and future demands. Park lands should be usable for active sports, recreation and programing. All neighborhoods should be within a 1/4-1/2-mile or less walking distance to a park. Such policies will be further explored in the forthcoming Parks Master Plan.
- 2. Wetlands, stormwater basins, steep slopes and foothills, although not considered active park lands (for the 10 acres per 1,000 residents
- lands (for the 10 acres per 1,000 residents

- goal), do provide scenic and recreational value for other purposes and are an important part of the mix. Trails planning should consider these open space areas.
- 3. Walking and biking access to parks is critical for local and consistent park usage. Park efforts should be focused to create parks within 1/4-1/2-mile or less walking distance from neighborhoods of significance.
- Parks should be somewhat equally distributed throughout the City in areas of significant population.
- 5. The three publicly owned open spaces
 (Tabernacle Square, Main Street Park, and
 the front lawn of the Police Station) on Main
 Street should be redesigned and improved to
 work with synergy, activating both park spaces
 and the larger Main Street area. These three
 parks need to attract visitors consistently
 through designs that provide a reason to



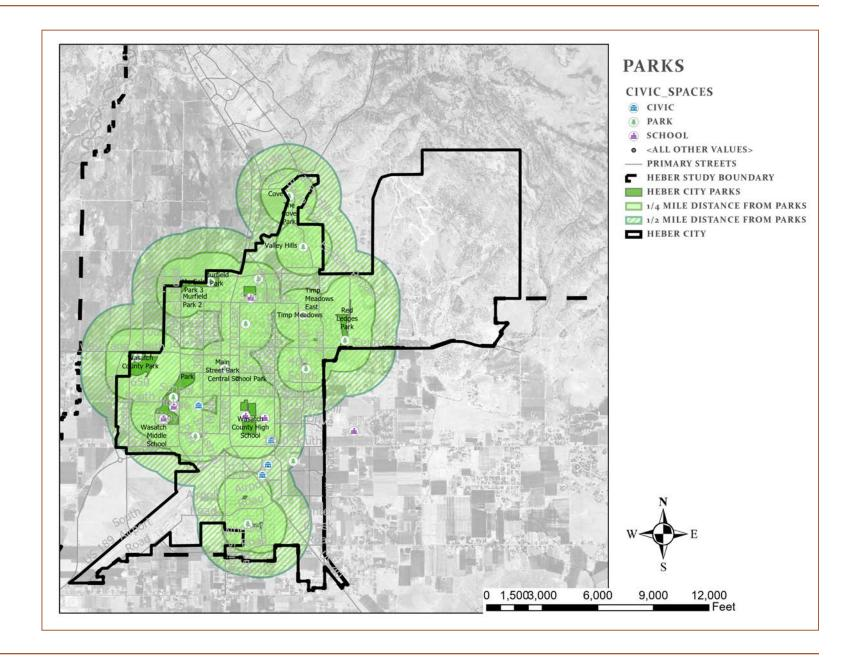












- return again and again. It is recommended that Main Street's public spaces have at least 250 days of activities a year and these park spaces offer opportunities to achieve that goal.
- 6. Heber City is in the process of creating a more detailed parks master plan. The guiding plan is to be a working plan that provides both long-term vision and near-term priorities and steps.
 - The master plan will identify the future park lands needed by both acreage/ population and walking distance.
 - The master plan will conduct a needs assessment for both active and passive recreation needs. The plan will include a facilities and programming assessment of all existing facilities and proposed needed facilities.
 - Along with park acreage and distribution, considerations for the parks master plan include a fishing pond and park, connections with trail systems and Provo River fishing access points.
 - The parks master plan will include recommendations for establishing open space/recreation requirements for new development.
 - The parks master plan will include funding recommendations for park land purchases, building parks, Main Street parks, and future recreational facilities and

- maintenance.
- The plan will establish priorities and include a capital improvements plan.
- The planning process will include input from residents, visitors and stakeholders.
- 7. In general, recreational opportunities are diverse, well-maintained and accessible.
- 8. Parks design, signage and activities should help to promote the City "brand" and help promote tourism opportunities both through tournaments and outdoor recreation.








8: MOBILITY AND STREETSCAPES

Mobility and Streetscapes Vision

Heber's streets are **safe** and **inviting** for **all travel modes**, including pedestrian, bike, car and bus.



Guiding Principles

- 1. Heber emphasizes streets that are comfortable and inviting for people walking and biking.
- 2. As Heber grows it continues using a well-connected street network system, similar to the historic pioneer grid.
- Heber maintains a system of bike routes around town with access to desired destinations and collaborates with neighboring communities on regional bike routes.
- Heber works with neighboring communities and the County on a bus system to connect our City with surrounding cities and nearby regional centers, including Salt Lake, Park City and Provo/Orem.

Existing Transportation System

With an original Brigham Young "plat of Zion" grid, the historic core has been developed with mobility and structure in mind. The layout of the blocks and streets creates a development pattern that is distinct, but not as functional as it once was when horses were the primary mode of transportation. Many roads lie on a very wide rights of way that are inconsistently filled with street features, including narrow asphalt widths, dirt shoulders, irrigation ditches, informal street tree plantings, and occasional curb, gutter, sidewalks and streetlights. Adjacent property owners use this extra space, mostly as a place to park vehicles. The overall appearance is disjointed but still provides an atmosphere of a rural small town. To some extent the highly rural past has defined Heber's roads over time. In the future, the wider rights of way characteristic of Heber's historic grid provide a unique opportunity for sidewalks or trails, large shade trees, bike lanes and green infrastructure for stormwater.

New subdivisions have a much more organized street appearance, with consistent roadway standards. However, they lack rural appearance, and feel "anywhere USA" due to generally conventional architecture and streetscapes.

The community has relied on US 40 to handle major traffic flows to destinations beyond and within City boundaries. Over the years, traffic on US 40 has grown significantly with rapidly expanding development in Wasatch and Summit Counties. In addition, the oil industry in the Vernal and Duchesne areas to the southeast has brought oil tankers to Main Street, exacerbating congestion and increasing noise levels.

Traffic on Main Street has grown to a point where a UDOT-sponsored western bypass alternatives study is underway. When a western bypass route is finalized and constructed, Main Street will see a significant reduction in large trucks and a reduction in vehicle traffic. A western bypass, where UDOT responsibility is shifted from Main Street to the new bypass, creates opportunities for Main Street to become a destination for business to grow and for placemaking to foster a pleasant street atmosphere.

Travel demand to access jobs near the ski resorts and in Salt Lake and the Provo-Orem areas has also increased; about four of five employed persons currently commutes out of the City.

Main Street and the bypass study are extremely important to Heber residents. Two high-response surveys were performed as part of the Main Street Study. 82% support making Main Street a more inviting corridor.

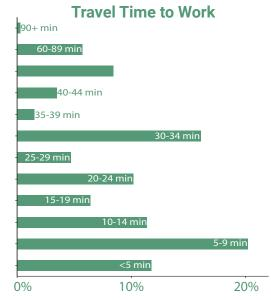
Some trails exist within Heber, but many opportunities exist to expand trails and create connections to destinations important to the community. Sidewalks may provide trail functions in some areas of the community, but they are intermittent.

What Could Heber's Future Transportation System Look Like?

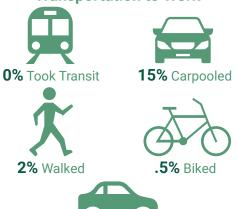
During the next decade, one of the western bypass road alternatives will likely be finalized and constructed. This will radically change Main Street by allowing the City to control how the street functions. Slower traffic speeds and roadway enhancements along the edges for pedestrians and bicyclists will change the ambiance in a very positive way. Bicycle-friendly east/west streets, with bike racks on Main Street's corners, will become the norm. Diagonal parking between 100 East and 100 West on east/west streets as they approach Main Street will assist in meeting downtown parking demands.

Historic streets in the downtown area will become pedestrian and bicycle-friendly, and the rural appearance will continue as irrigation ditches remain a significant feature. Reduced pavement widths and a greater use of swales will change the way new subdivisions look and function. Collector roads parallel to the major roads will act as an alternative to using US 40.

Key Facts: Heber Commuting



Transportation to Work



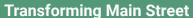
77% Drove Alone

Source: ESRI/American Community Survey



Reimagining Streets in the Historic Core









New Ideas for Other Downtown Streets



An Option for a Mountain Connector Street

Often cities think of roads simply as conduits for moving vehicles quickly and efficiently. This may be the case for freeways or high-speed highways, but most city streets, especially residential ones, should also serve the role of public space—places where people can stop and enjoy a conversation or a meal, or where you might even find children playing. In many communities, the car-focused approach has created streetscapes that are too inhospitable for pedestrians or cyclists to use.

By contrast, a "complete street" design integrates diverse modes of transportation in a way that benefits the widest portion of a city's population. A basic complete street would typically include bike lanes, comfortably-sized adjacent sidewalks and narrower traffic lanes for speed calming. Complete streets systems can also include a paved multi-use path, dedicated transit lanes, street furniture, other traffic calming devices and transit stations. Curb bulb-outs and raised crosswalks are also often used to increase crossing safety. The width and placement of these additional amenities varies depending on the size and type of facility.

Advancements in artificial intelligence will bring changes to the transportation system and individual travel patterns in the future. Self-driving cars, delivery vehicles and possibly semi-trucks may no longer need a human driver. Implications of this likely change to our transportation modes

include people starting their work day while in the car, a potential for increased sprawl as distance from work issues are reduced, the need for less on-site parking, the need for better drop-off accommodations, the potential for more vehicle sharing and, therefor, reduced traffic volume, and reduced accidents because the AI is always focused on the task of driving.

Strategies - Achieving Walkable, Safe Streets

- 1. Develop and adopt new Citywide street cross sections, with a focus on complete streets.
 - In new neighborhoods, consider street cross sections that provide at least
 5-foot sidewalks and a large park strip to separate pedestrians from traffic. Consider alternatives such as construction of an
 8- to 10-foot sidewalk on one side of City streets.
 - In mountainous areas consider a trail and street cross section where the trail is well separated from the street with natural vegetation and swales.
 - Downtown sidewalks should be 14 feet or more in width to allow for sidewalk dining.
 - In the historic core, retain the rural appearance by continuing to daylight certain designated irrigation ditches, but protect them from pollution with adjacent









Maintain and extend Heber's historic street grid pattern on flat to moderate terrain to encourage connectivity, convenience and improved appearance.





- swales that catch street runoff.
- Allow for on-street parking, but reduce the paved width of streets.
- Design street cross sections to reduce the conflicts between cars, pedestrians and bicycles, especially at intersections, by adding features such as bulb outs, crosswalks and bike lanes.
- Large, thriving street trees become an important part of the streetscape. Heber becomes a Tree City USA designee.
- Create a connectedness ordinance based on a ratio of intersections, block length and a consideration of the need for additional connections to service adjacent areas. Include incentives if the developer will lose a lot where a connection is needed.
- Consider the concept of parallel roads to US 40 that can carry local traffic, so not all cars have to use US 40 to move north and south.
- 4. Maintain the historic grid pattern on flat to moderate terrain.
- Consider the use of roundabouts in locations where traffic speeds necessitate a reduction, intersection capacity is problematic and studies show a benefit. Careful consideration of pedestrian traffic issues should be included in the study.
- Adopt a complete streets approach for regional planning. Engage with regional

- planning partners and programming processes to encourage the funding of a balanced, multimodal transportation system, emphasizing adjacent trails within Heber City's borders and in context with Wasatch County neighbors.
- 7. Adopt a complete streets approach to the local transportation system design.
 - Encourage street connectivity
 as a priority when planning new
 developments and other land use and
 transportation planning. Consult Utah
 Street Connectivity Guide sponsored
 by Mountainland Association of
 Governments.
 - Consider all modes (car, bike, walking, future transit) and user needs when projects are designed and implemented in the public right-of-way. Standards should be developed and consistently applied to consider these needs.
 - Consider public health and reduce air contaminants by encouraging designs that encourage walking and biking. Consider safety, especially in the design of cross walks and trails, with trails well separated from vehicles.
 - Consider changes that make the network more safe, livable, understandable and hospitable for all modes, users and trip types, including recreational and

- commuter bicycle riders, pedestrians of all ages and abilities, auto and transit users, and large freight haulers.
- Strengthen sense of community by restoring connectivity to portions of the community divided by large roadways and intersections, such as Main Street or the future bypass.



- 1. Formalize an organization composed of Wasatch County, communities, UDOT, MAG, non-profits, and the County to promote a coordinated effort for trails into the mountains, trail connections between cities and trails along canals, creeks and rivers.
- Consider a staff person designated to manage, oversee construction, seek additional funding, etc. for Countywide trails (see Parks and Trails chapter).
- 3. Seek regular funding to build and maintain trails.
- 4. Consider fundraising events and such techniques as crowd share funding.
- 5. Adopt trail cross sections appropriate to the user and location in the community





Trails Designed for User Safety and Enjoyment

Where possible, trails should be separate from roadways, immersing users in nature, whether enjoying bike ride in the mountains or walking along the envisioned lake-to-lake trail.







Public transportation adds an affordable and attractive option for commuting and recreation.

Strategies - Establishing a Transit System

- Complete the bus transit study, secure funding sources and begin structuring the system.
 Small buses may be warranted for the initial start up.
- Consider a hub location at the airport and one on the north end of Heber, but also add stops downtown.
- 3. In addition to managing work-related trips, create alternate schedules for the ski season.

Strategies - Improving Main Street

- Actively promote the completion of the western bypass study and lobby for construction dollars.
- 2. Negotiate with UDOT to discontinue their jurisdictional responsibility for Main Street and to accept responsibility for the new western bypass road. Local control of the Main Street right of way will provide more flexible options for street reconfiguration and a more pleasant environment to foster Main Street business.
- Begin recommended improvements to Main Street to slow traffic down, as per Chapter
 and the Main Street Study found in the Appendix.
- Consider testing the new right of way concepts for Main Street using a temporary, "tactical urbanism" approach. For example, temporary paint and low-cost barriers could

be used to illustrate how a complete street feels and functions.

How Could the Heber Valley Airport Change?

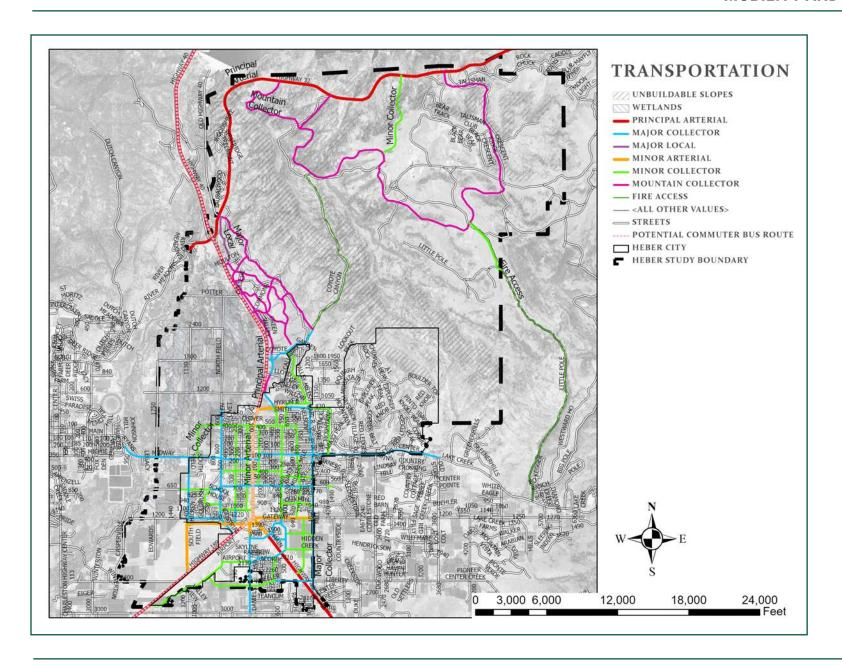
The Airport's future is currently under study. When that study is complete, this section of the general plan should be updated.

Strategies - Parking Policy Supportive of Mobility and Efficient Land Use

- 1. Review and update ordinances, including modern policies such as park once districts, right sizing parking for capacity, shared parking and bike and transit-related parking requirement reductions.
- 2. Heber City should manage on-street parking downtown and develop a parking plan that includes wayfinding.









9: JOBS AND ECONOMIC DEVELOPMENT

Jobs and Economic Development Vision

Heber's **economic vitality** enables most residents to work in town if they choose.

The City **attracts and partners with employers** in key industry sectors to locate in the **downtown**, in **new town centers**, and in the **business center** on the south end of downtown.



Guiding Principles

- 1. Heber fosters an environment that supports local business.
- 2. Heber supports and grows its emerging recreation and tourism industry, as well as opportunities in technology, research and development, professional/office, medicine/healthcare and light manufacturing.
- Heber continues to support its historic economic status as a support center for surrounding agricultural operations and as the valley's retail and entertainment destination.



Existing Economic Climate

Located along the valley's main highway corridors and with a long history of providing the goods and services that most people need countywide, Heber functions as the "hub" community for Wasatch County. Its traditional Main Street shopping district is complemented by grocery stores, big box retail and home improvement stores. Reinvestment in Main Street will reward the City with a long-term shopping and gathering place into the distant future.

While there are quality local jobs, there is



an insufficient number relative to the City's workforce, and many jobs don't provide the income needed to live in the valley. Instead, many residents commute to job markets in Salt Lake and the Provo/Orem areas. Housing prices and rents have also risen disproportionately to income over the last ten years, making it difficult for workers earning lower wages to remain in Heber. Attracting higher paying jobs and long-term employers should be an important part of the City's economic development strategy.

Though a healthy mix of small shops and larger retail is available in Heber, a recent Lewis, Young, Robertson and Burningham study revealed some shopping and service categories that the City does not provide well. Supporting the existing retail mix and adding in missing or underrepresented categories could become a focus of an economic development plan.

How Could Heber's Business Environment Evolve?

Although being the hub city in the County creates its own synergy and market demand, it cannot be relied on to provide all that is needed for positive long-term growth. Main Street is the recognizable center that residents believe needs improvement. A revitalized Main Street with reduced traffic, a pedestrian friendly and quieter environment, mixed uses, thriving businesses and active

gathering spaces is achievable over time and can become a major force for attracting additional economic development.

A Community Reinvestment Agency (CRA) should be created to improve funding options. A CRA derives its funding from the property taxes generated by new development. Through the establishment of a project area that encompasses properties that front on 100 East and 100 West, the property taxes from redevelopment and new infill development can be captured for use by the CRA. CRA funds are required to be reinvested in a defined project area and can be used for a variety of enhancements, especially infrastructure repairs and improvements.

With considerable effort, the Heber Valley Railroad and nearby regional recreation facilities can become a cohesive recreation and arts node within the City, with a great connection to downtown along 100 South.

Emerging regional retail businesses to the north and south end of Main Street could become gateway features that clearly state when you have arrived in Heber. The City should limit further standard strip commercial growth along the highways, focusing instead on creating distinctive gateways into town. On the south end there is potential for tech businesses to thrive.

Key Facts: Heber Jobs





705Total Businesses



Employment







1.9%

Unemployment Rate

Source: ESRI/American Community Survey



Industries Most Important to Heber's

Future (top 3, according to public feedback during Heber's visioning process)

- 1. Recreation and tourism
- 2. Agriculture
- 3. Tech/research & development





New centers will emerge at River Road, at Utah Valley University, near the Jordanelle and up on the mountain that will have Heber's influence, as the City provides models for town center development.

More work-from-home opportunities and artificial intelligence systems are trends we can expect in the future. Encouraging more flexible home occupations will help foster additional jobs in Heber. Creating training partnerships with Utah Vally University and other organizations to address an artificial intelligence boom will be critical for continued, diversified job growth.

Strategies - Downtown Economic Development (see additional strategies in Chapter 5)

- Create a Community Reinvestment Agency (CRA) project area, that will provide an additional source of funding for the downtown area. Include an incubator business fund using CRA funds.
- Encourage a storefront width that promotes smaller businesses and historic architectural features along Main Street in City ordinances.
- 3. Include some national chains in the mix to assure additional downtown patronage.
- 4. Consider ordnance amendments that avoid drive-up lanes and windows facing Main

- Street; consider prohibiting drive-through businesses downtown.
- 5. Activate Main Street public spaces so residents and visitors want to visit repeatedly, bringing people downtown consistently.
- 6. Initiate a branding study to provide guidance for strategy and message consistency.
- 7. Restructure capital Improvements, City ordinances, sign plans (including wayfinding) to promote and reinforce the brand.
- 8. Incorporate recognizable physical improvements downtown that strengthen the City's brand.
- 9. Increase the number of local and regional events.
- 10. Revise zoning ordinances to promote infill and redevelopment and incentivize a mixture of uses downtown, including residential.
- 11. Identify key historic buildings and adopt a historic preservation ordinance with incentives to preserve those sites.

Strategies - Economic Development Throughout the City

- 1. Promote opportunities in technology, research and development, professional/office, and light manufacturing.
- 2. Attract businesses that have reduced impacts on air and water quality; discourage those that increase noise pollution or degrade the

- recreation environment/brand.
- Downtown and the South Town centers provide the focus for the above sectors. Light manufacturing is best clustered in the South Town area.
- Foster connections with Utah Valley University to create a partnership for incubator businesses and needed training for targeted professions.
- Promote a business center, including tech businesses, associated Utah Valley University's Wasatch campus.
- Consider emphasizing tech businesses in downtown, the South Town area and as infill in the recreation/tourism hub.
- Consider deriving additional funding from tourism/hospitality businesses that could generate funds for citywide recreation, trails and downtown improvements.
- Address issues with outside/inside storage developments in ordinance amendments, and prevent them from building on prominent corners or blocks.
- Continue to promote Heber's historic economic status as a support center or hub for surrounding agricultural operations and the valley's retail, entertainment and job destination.
- 10. Define the historic architectural character of Heber and incorporate design standards in

City ordinances to showcase that character in new buildings downtown.

Strategies - Enhancing Retail Sales

- 1. Attract business sectors that are currently underrepresented in Heber, including clothing and accessories, furniture and home furnishings, miscellaneous retail trade (smaller shops), business management companies and enterprises (offices), arts, entertainment and recreation, health and personal services, goods/necessities, natural foods store, mid-grade dining (\$15-\$25 per person), used-books store, and technology stores (computers, IT services).*
- 2. Plan for and develop civic uses such as midsized plazas, a bike/scooter share hub and community fair/farmers market space.*
- Create an economic incentive-based strategy to assist in reducing vacancy and increasing diversity in the variety of businesses in Heber.
- 4. Promote a chamber of commerce organization to represent local businesses, foster historic preservation and attract visitors using Heber's brand.

*As suggested by Lewis Young and Downtown Revitalization Services

Sales Tax Leakage Analysis

- Heber City is capturing 145% of all taxable retail sales as compared to average taxable sales for the State of Utah.
- Significant Leakage: clothing & accessories, furniture & home furnishings, and miscellaneous retail trade.
- Significant Capture: building materials & garden equipment, food & beverage, motor vehicle, and health care & social assistance





Strategies - Enhancing Long-Term Resiliency


- Track business trends and promote a diversity of industries and professions to establish resiliency. Consider hiring an economic development professional.
- Coordinate increased broadband services
 while helping to reduce costs within the City.
 This includes coordination of ditch digging and
 increasing speeds, which help to foster job
 opportunities, including home-based business.
- 3. Create more flexible home occupation ordinances to reflect work-from-home trends.
- 4. Establish ordinance changes to promote solar power and charging stations.
- 5. Work toward a partnership with Heber Light and Power to achieve greater emphasis on renewable energy sources.
- Set the example for renewable energy through municipal purchases of electric vehicles, solar power installations, scooters, and on-site public charging stations.
- 7. Embrace transportation options that minimize pollution by reducing individual vehicle trips (see Chapter 8, Mobility and Streetscapes for more detail).
- 8. Improve the walkability and bikeability of Heber City.
- 9. Work with transit agencies to provide mass transit options.

- 10. Enhance the regional economy with supportive street design.
- Provide for freight trucks on designated routes and at critical network connections.
- Increase the economic value of business districts and neighborhoods through more transportation choices and community amenities; focus on cost savings through full utilization of existing infrastructure.












10: GENERAL PLAN PRIORITIES



Higher Priority Strategies

All of the strategies in the various chapters are important, but the sheer number of potential strategies becomes unwieldy for City staff to determine where to start and how to measure progress. Some strategies can be postponed and included in later initiatives, but there are priorities that should be addressed more quickly.

The Steering Committee helped set the priorities that follow, along with the City's staff and planning consultant. Higher priority strategies are those in which there is consensus about addressing the strategy as soon as possible. Lower priority strategies are important but have less consensus about their urgency.

Quality Neighborhoods

- Consider areas for mixed use housing and mixed housing types, especially adjacent to the downtown and in emerging centers.
- 2. Consider land use changes to grow the

- connection between Historic Downtown the Recreation and Arts District along 100 South. Consider tourism-based businesses, and more flexible options for homeowners, such as more flexible home occupation ordinances, live/work opportunities, bed and breakfasts and other residence-based businesses.
- 3. Open space amenities should be a central feature in a neighborhood and may include parks, plazas, trails, community gardens, small plot farms or other space that can be used by residents. Quality open space amenities include long-term management and maintenance plans.
- 4. As part of a new zoning ordinance, create incentives or new zones to enable rural and mountain residential clusters that permanently designate open space for agricultural, natural, passive recreation or shared equestrian uses.
- In new neighborhoods at Jordanelle Mountain, Lakeside, North Village, and Utah Valley University Village create walkable, compact

- neighborhoods with significant natural open space and mountain-themed town centers.
- Consider an incentive-based system with a base lot size that can be reduced by achieving city goals for open space, walkability, trails, views and stormwater reduction.
- 7. Support redevelopment and enhancement of existing homes in the Historic Core.
- Include quality building materials and architectural standards as part of the new ordinances.
- Explore ways to reduce air pollution from homes and businesses and improve efficiency.

Summary

These strategies reflect an emphasis on mixed use/infill, the Recreation and Arts District, open space, clustering, housing quality, clear skies and downtown.

2020 Moderate Income Housing Plan Work Efforts

- 1. Update the accessory apartment ordinance to eliminate barriers.
- 2. Continue to require deed restricted housing aimed at the 50% AMI and below category, and track City progress.
- 3. Track spending of the affordable housing fund

- and emphasize workforce housing.
- 4. Study the pros and cons of waiving building permit fees for qualifying projects or portions of projects. Track additional units produced.
- Consider areas for mixed use housing and mixed housing types, especially adjacent to the downtown and in emerging centers.
- Create a mixed housing types cluster subdivision ordinance.
- 7. Consider an update study of the fee-in-lieu program to assure that fees are reasonably commensurate with actual construction costs.

Centers and Gathering Places

- 1. Create a Downtown Development Authority, such as a Community Reinvestment Agency.
- Increase activity downtown. Activate
 downtown through public spaces
 (streetscapes, alleys, and the three parks) that
 attract people, so that residents and visitors
 want to return over and over again.
- Conduct a downtown placemaking and recreation branding study, and reinforce findings through City ordinances, programs and visible improvements.
- In the South Town tech center, through ordinance revisions, incorporate more town center characteristics.

- Create a parking plan and management strategy.
- 6. Promote historic architecture in the Historic Downtown District, and promote interesting "mountain modern" architectural building features at the four new centers.
- Prevent standard strip commercial development through ordinance modifications.
- 8. Assure dark sky compliance for all lighting in all centers.
- 9. In the Recreation and Arts District, develop an economic development strategy to begin transitioning to more consistent uses.

Summary

These strategies reflect an emphasis on Downtown, South Town, architectural features, dark skies and the tecreation and Arts District.

Open Space and Rural Character

- 1. Consider bonding as an important open space preservation strategy.
- Develop a system to purchase or transfer development rights (TDR) with implementation through the zoning ordinance. Consider crowd sourcing funding, density transfers, etc.
- Review and update rural zoning ordinances.
 Rural zoning should have a minimum 20-acre



lot size.

- 4. Partner with non-profits, such as Utah Open Lands.
- 5. The City could explore ways tourism could financially support open space preservation through a hotel tax or recreation fee.

Summary

These strategies reflect an emphasis on preserving and creating open space through various techniques, including bonding and the use of tourism dollars.

Outdoor Recreation, Parks and Trails

- 1. Heber City will plan for providing usable and programmable parks for current and future populations at a ratio of 10 acres per 1,000 residents.
- Plan and develop a lake-to-lake trails system, connecting Jordanelle Reservoir to Deer Creek Reservoir.
- Continue to improve and connect trails to valley and mountain amenities. Trails provide access to the City's beautiful setting, including nearby canyons, mountains, lakes and the Provo River.
- 4. The three publicly owned open spaces (Tabernacle Square, Main Street Park, and the front lawn of the Police Station) on Main

- Street should be redesigned and improved to work synergistically to activate Main Street.
- 5. Parks design, signage and activities should help to promote the City "brand".

Summary

These strategies reflect an emphasis on creating new trails along the Provo River and to valley/ mountain amenities, activating Main Street parks and providing more parks internal to the City.

Mobility and Streetscapes

- Develop and adopt new Citywide street cross sections, with a focus on complete streets,
 5-foot minimum sidewalks, larger park strips, narrower street widths and swales.
- 2. Begin recommended improvements to Main Street to slow traffic down.
- 3. Consider the use of roundabouts in certain studied locations.
- 4. Actively promote the completion of the western bypass study and lobby for construction dollars.

Summary


These strategies reflect an emphasis on new street cross sections that promote swales and adjacent trails, improving Main Street, considering roundabouts and completing the bypass.

Jobs and Economic Development

- 1. Create a Community Reinvestment Agency project area.
- 2. Activate Main Street public spaces so residents and visitors want to visit repeatedly.
- 3. Revise zoning ordinances to promote infill and redevelopment and incentivize a mixture of uses.
- 4. Promote a business center, including tech businesses, associated with Utah Valley University.
- 5. Promote opportunities in technology, research and development, professional/office and light manufacturing.
- 6. Create an economic incentive-based strategy.
- 7. Attract businesses that have reduced impacts on air and water quality and decreased noise pollution.

Summary

These strategies reflect an emphasis on Main Street by creating a new financing tool (CRA), mixing uses, providing more jobs in a coordinated manner with Utah Valley University, attracting clean jobs and developing an incentive-based economic development plan/strategy.







Documents in the Appendix

The Appendix contains a series of documents listed below:

- Heber City Downtown Study (Downtown Redevelopment Service)
- General Plan Land Use Study (Lewis Young Robertson & Burningham)
- Moderate Income Housing Plan
- Presentation: Vision Celebration and General Plan Kick-Off (August 28, 2019)
- Presentation: Workshop Values Summary (March 20, 2019)

